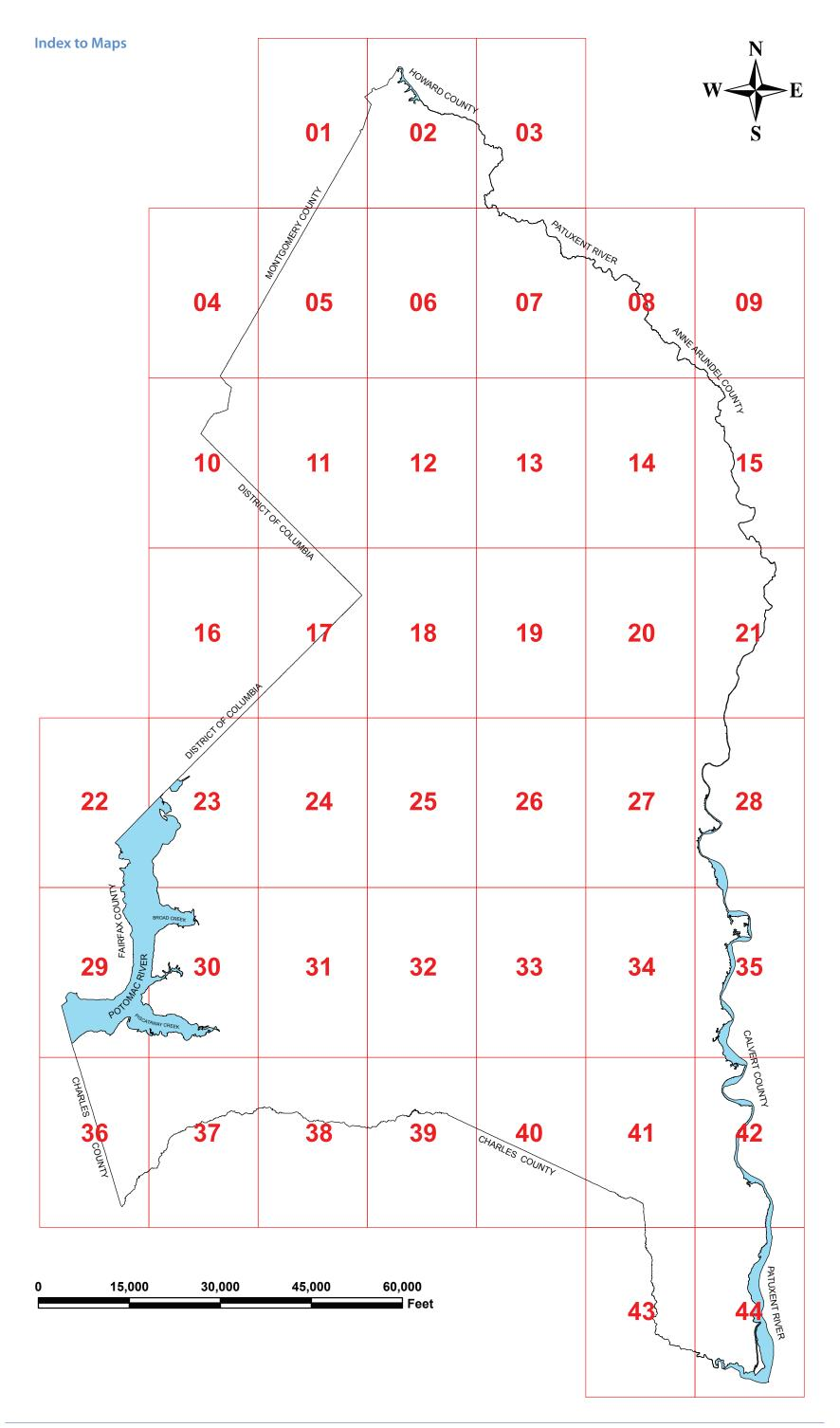
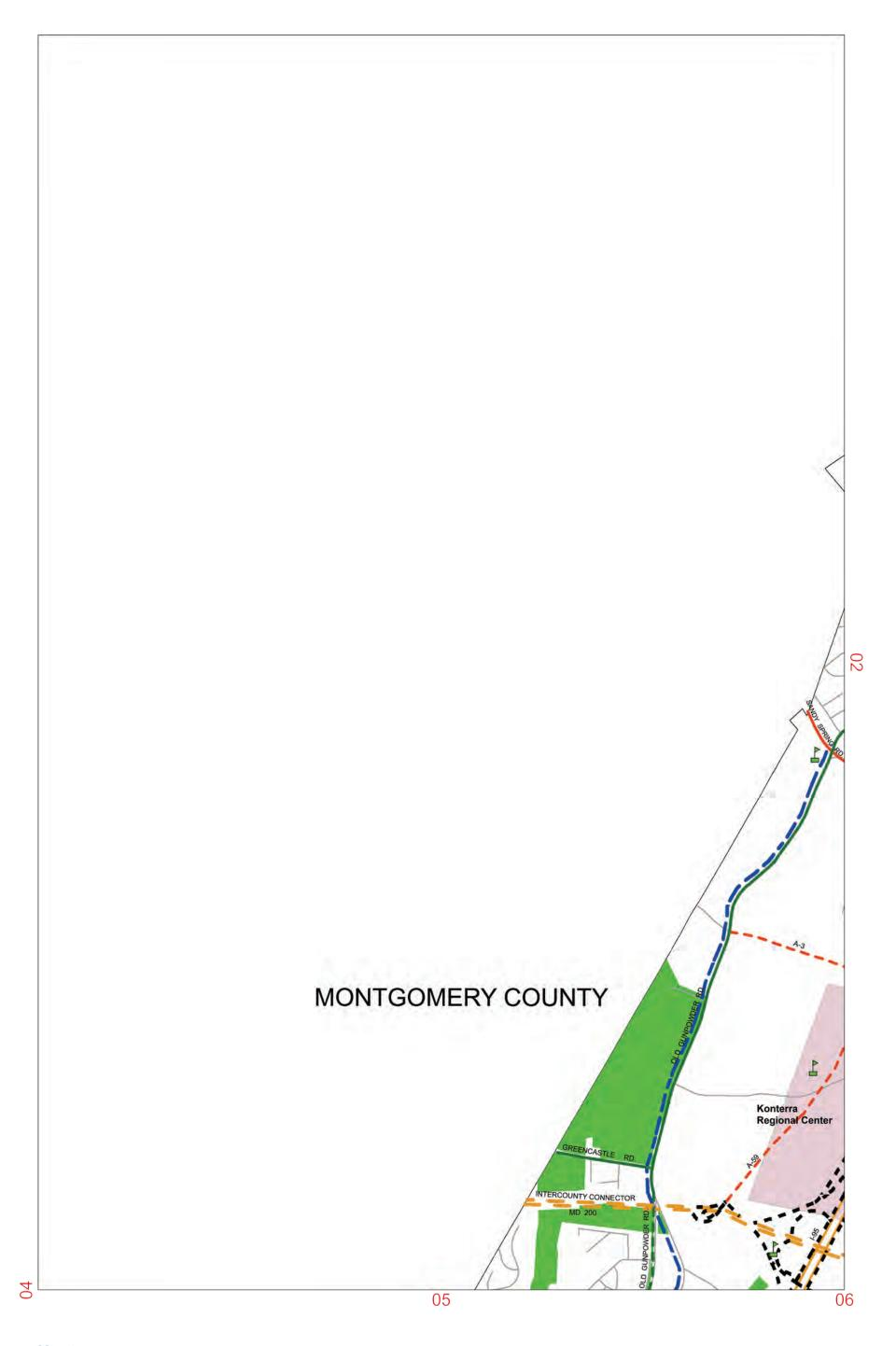
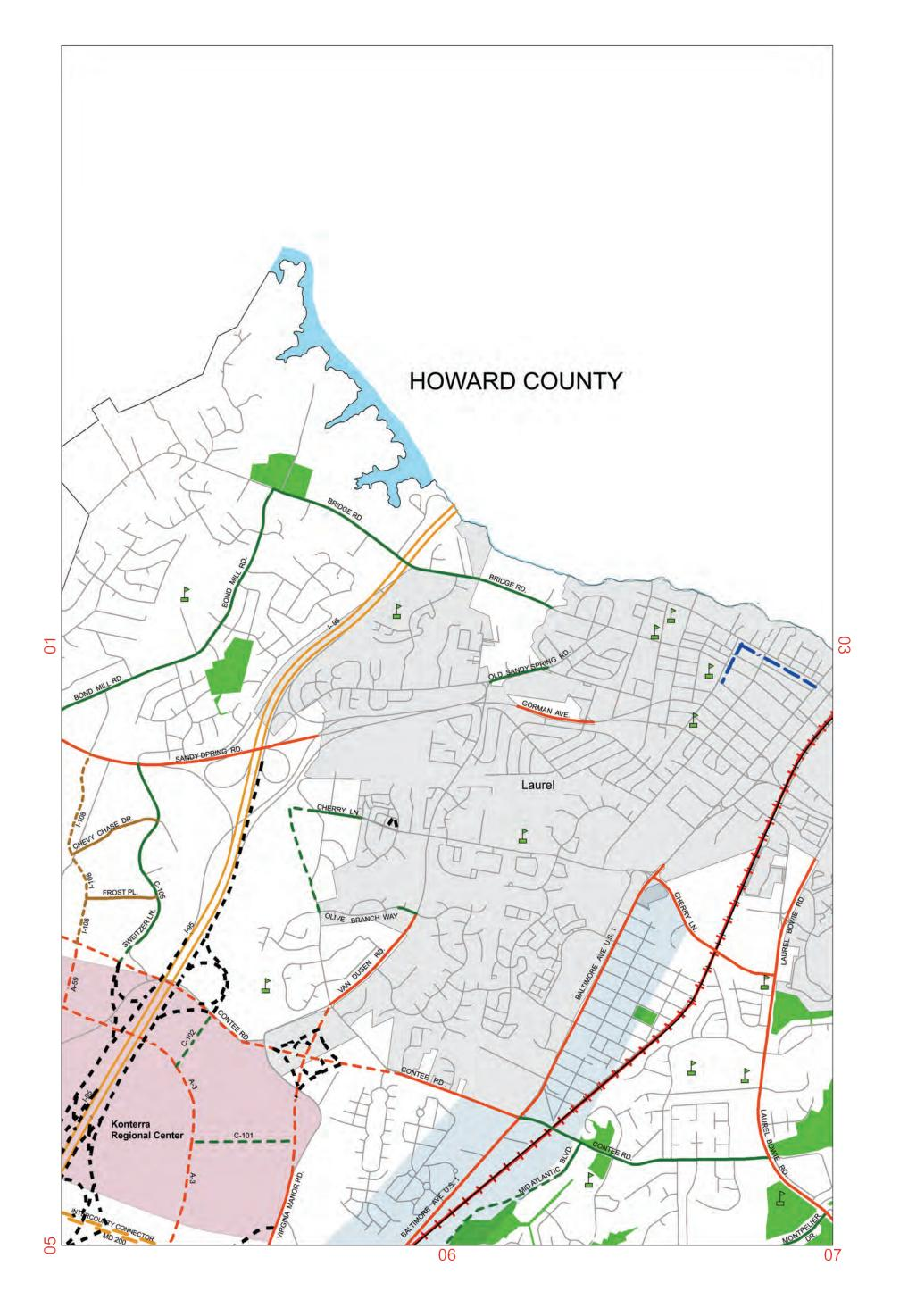


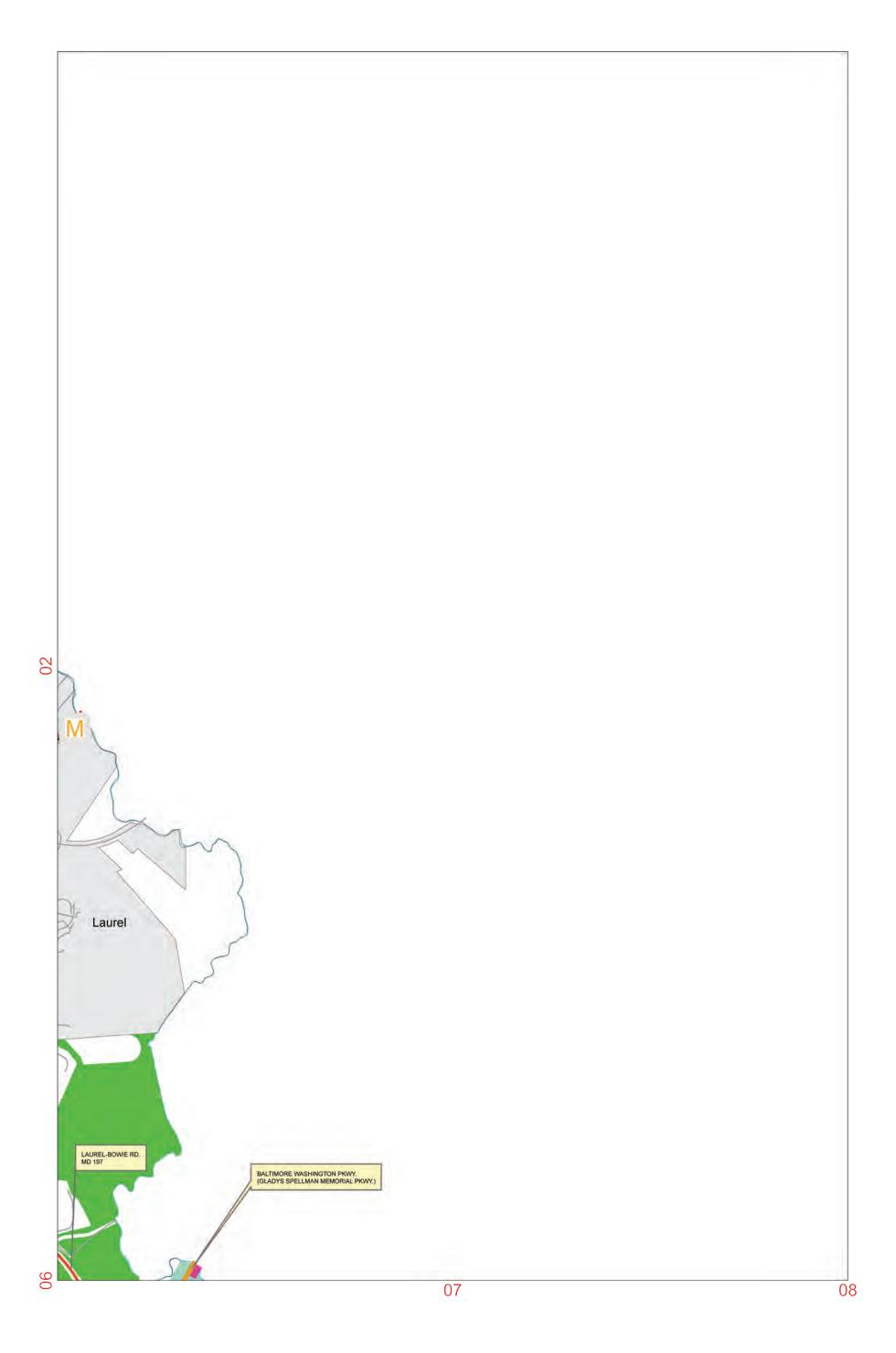
This map may not be reproduced, stored in a retrieval system, or transmitted in any form, including electronic or by photo reproduction, without the expressed, written permission of The Maryland-National Capital Park and Planning Commission. Maps are accurate as of the revision date(s) indicated herein. For current information, contact the Prince George's County Planning Department in Upper Marlboro, Maryland.



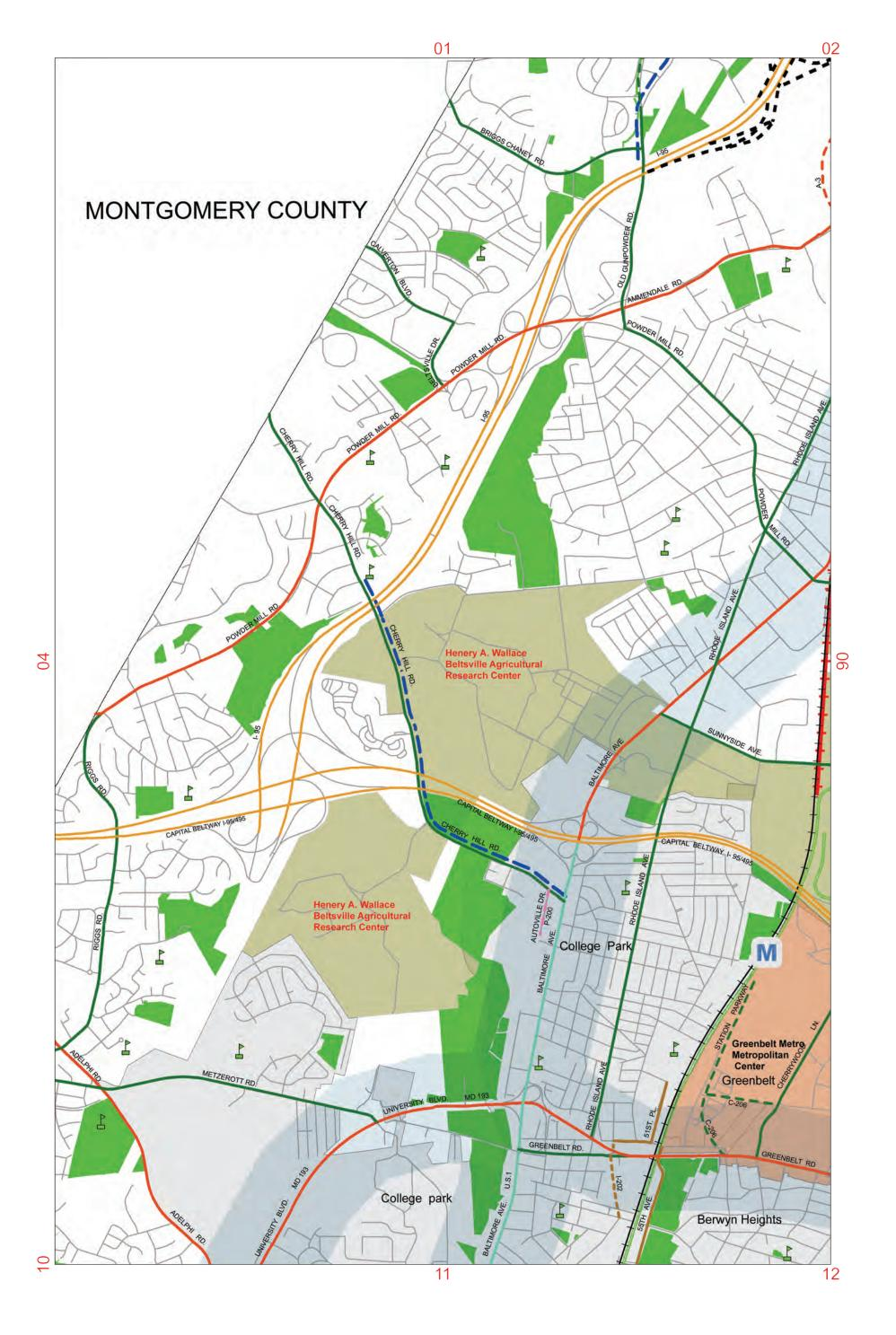


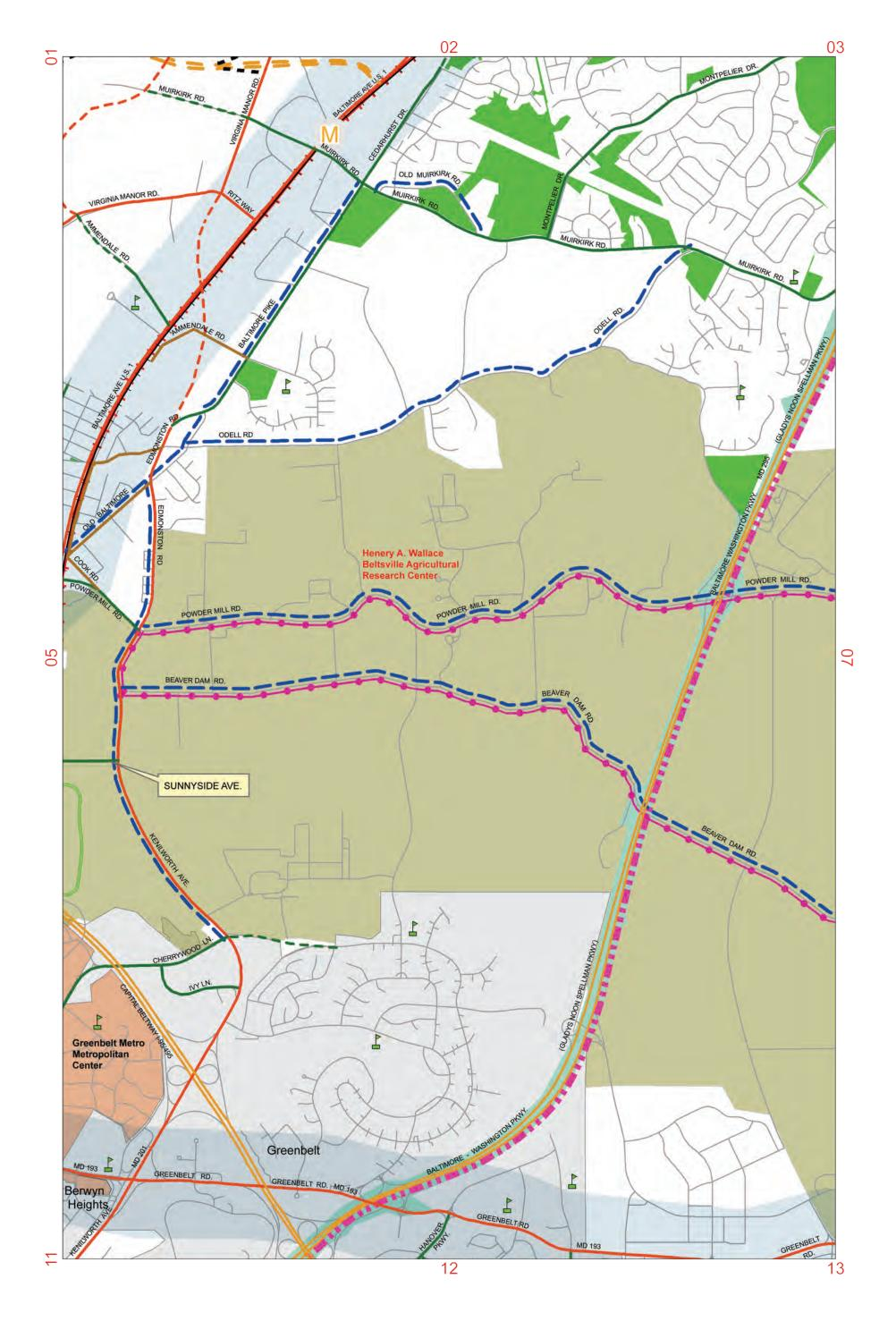
Map 01



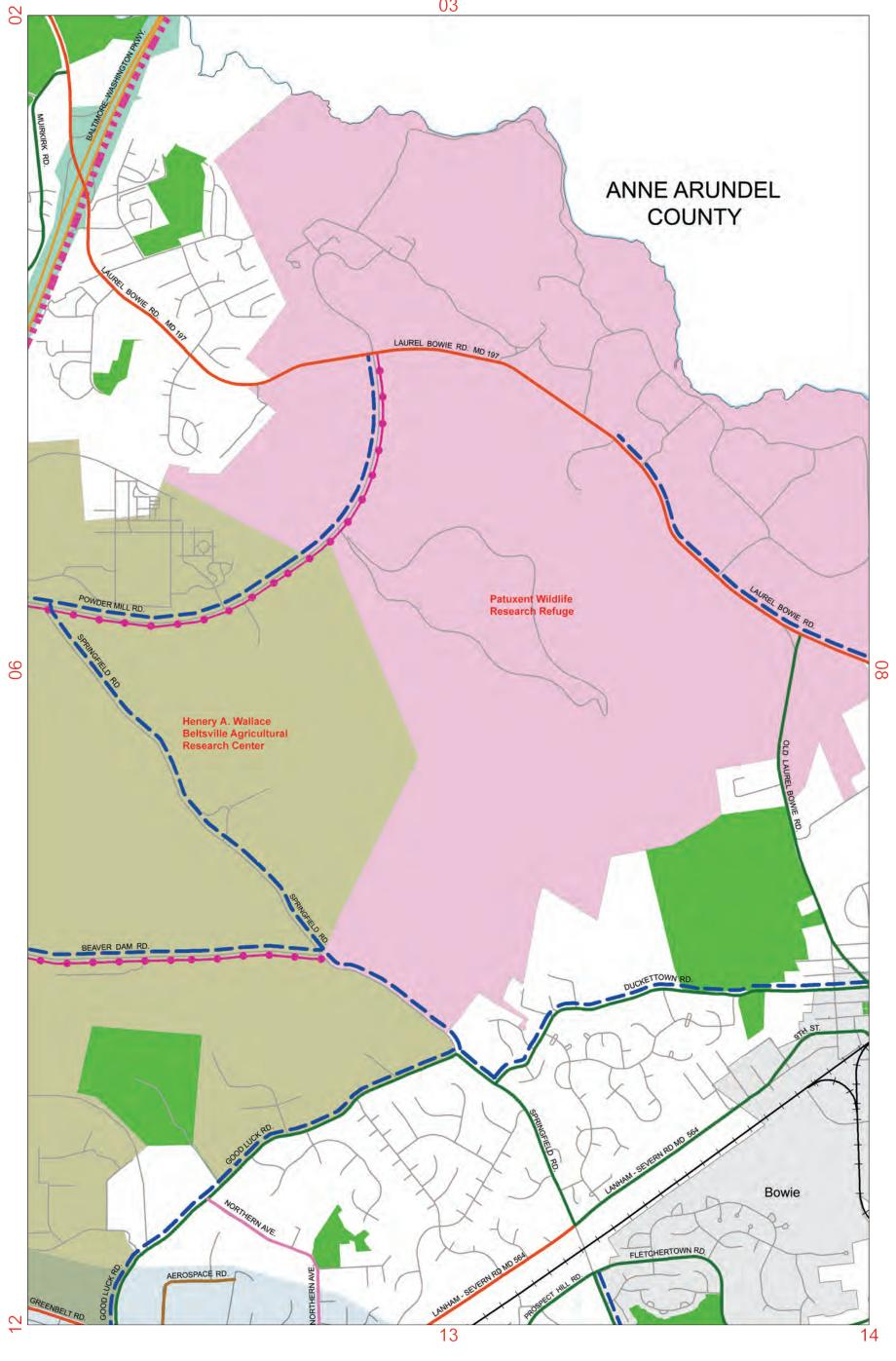


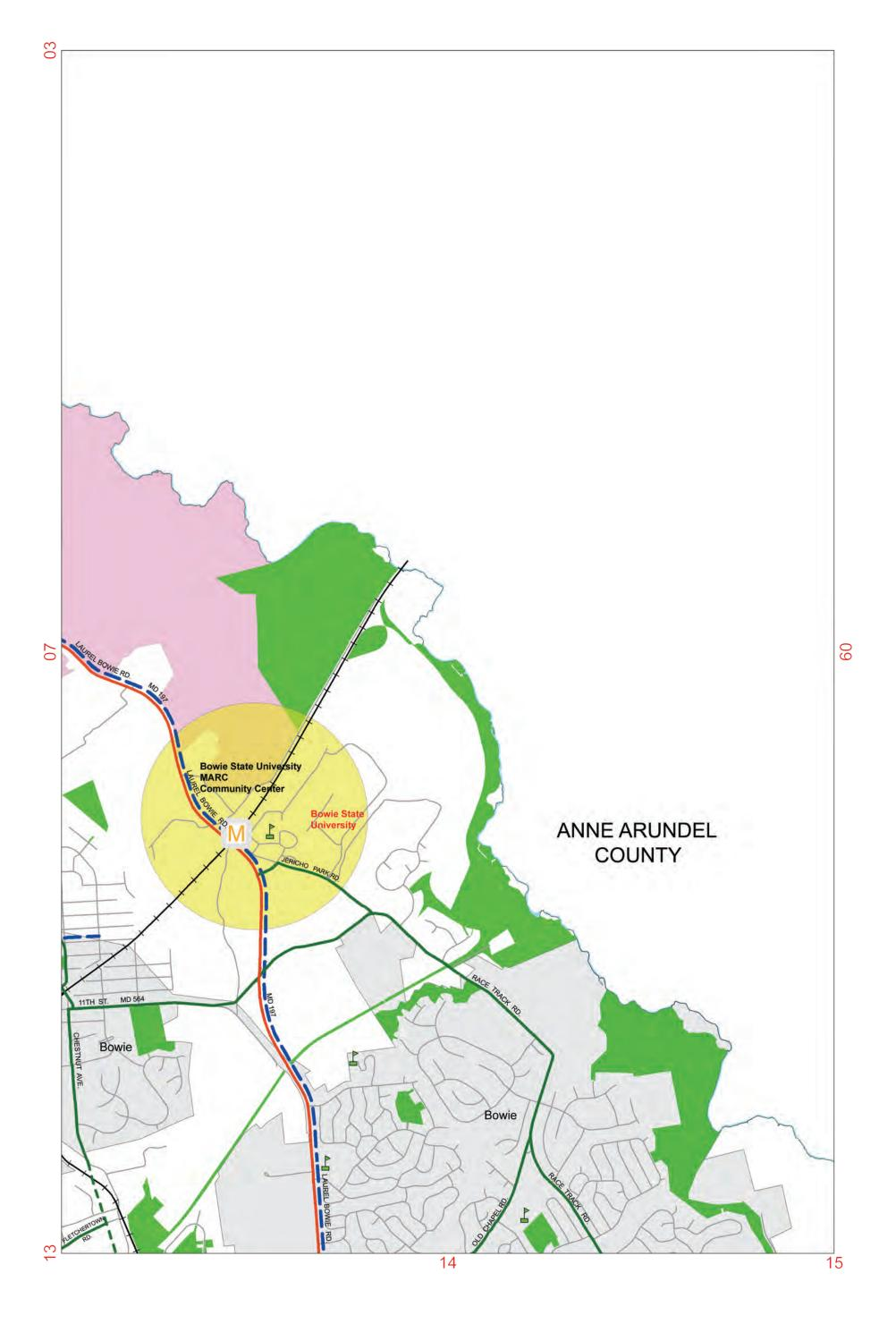
78




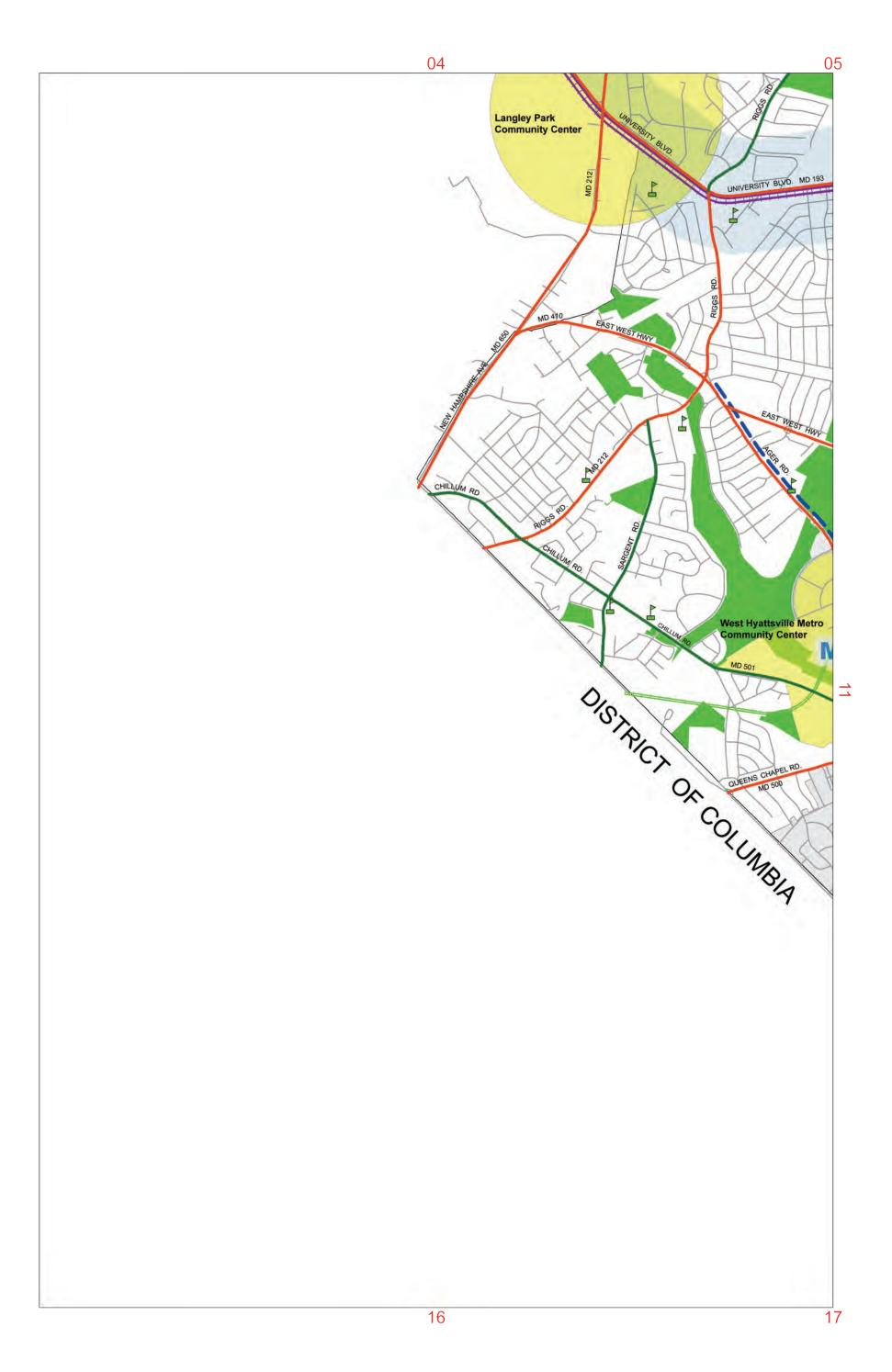




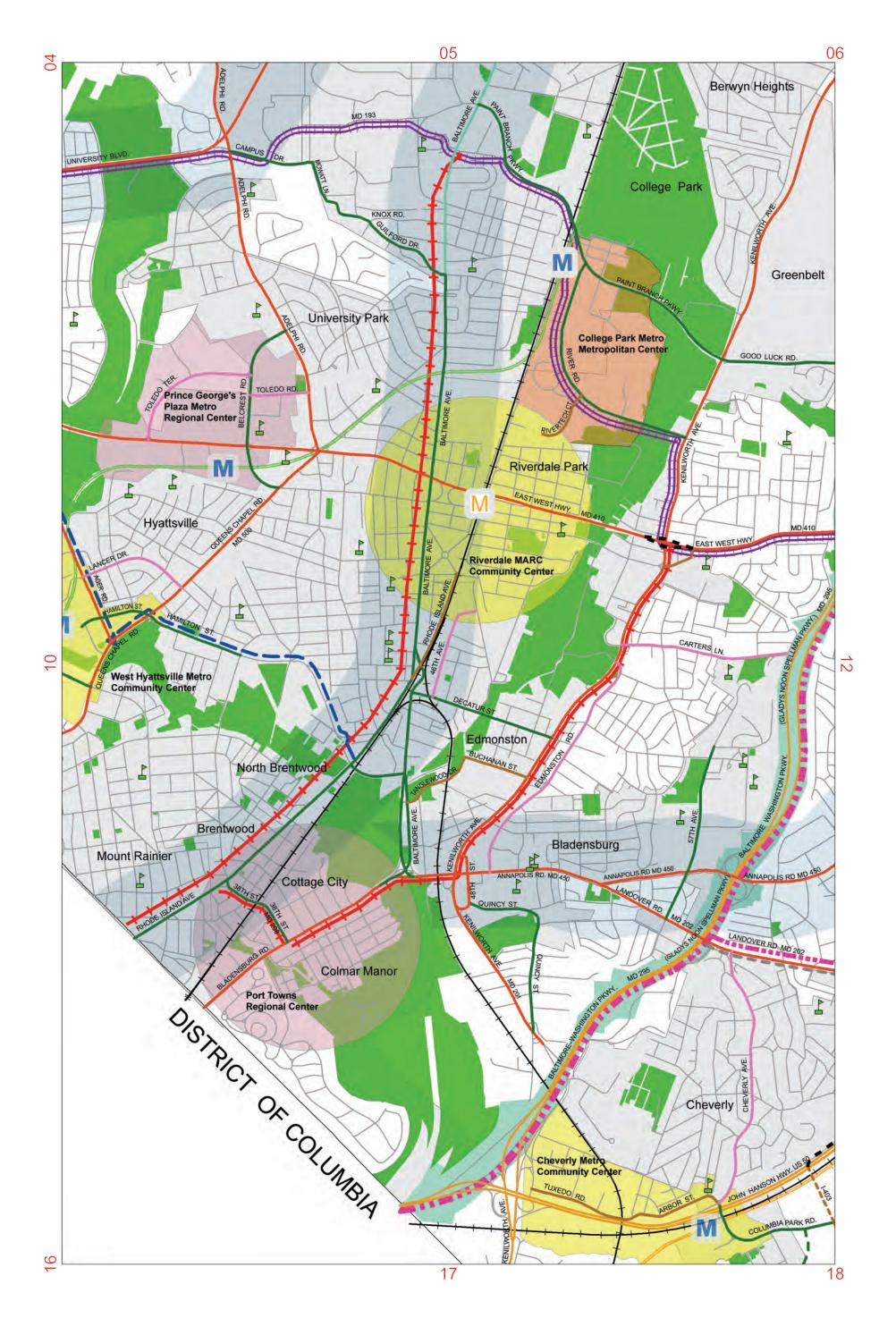




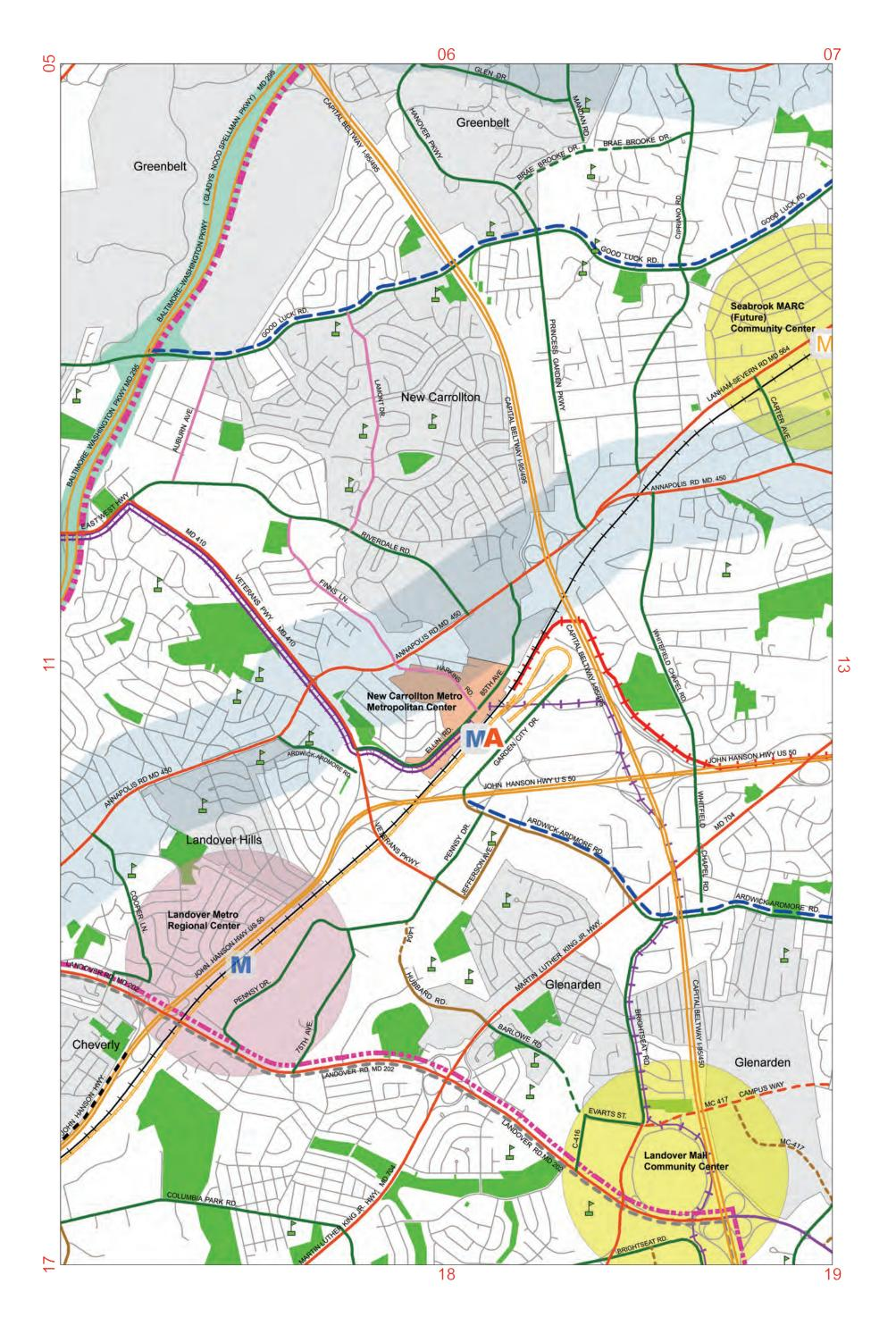




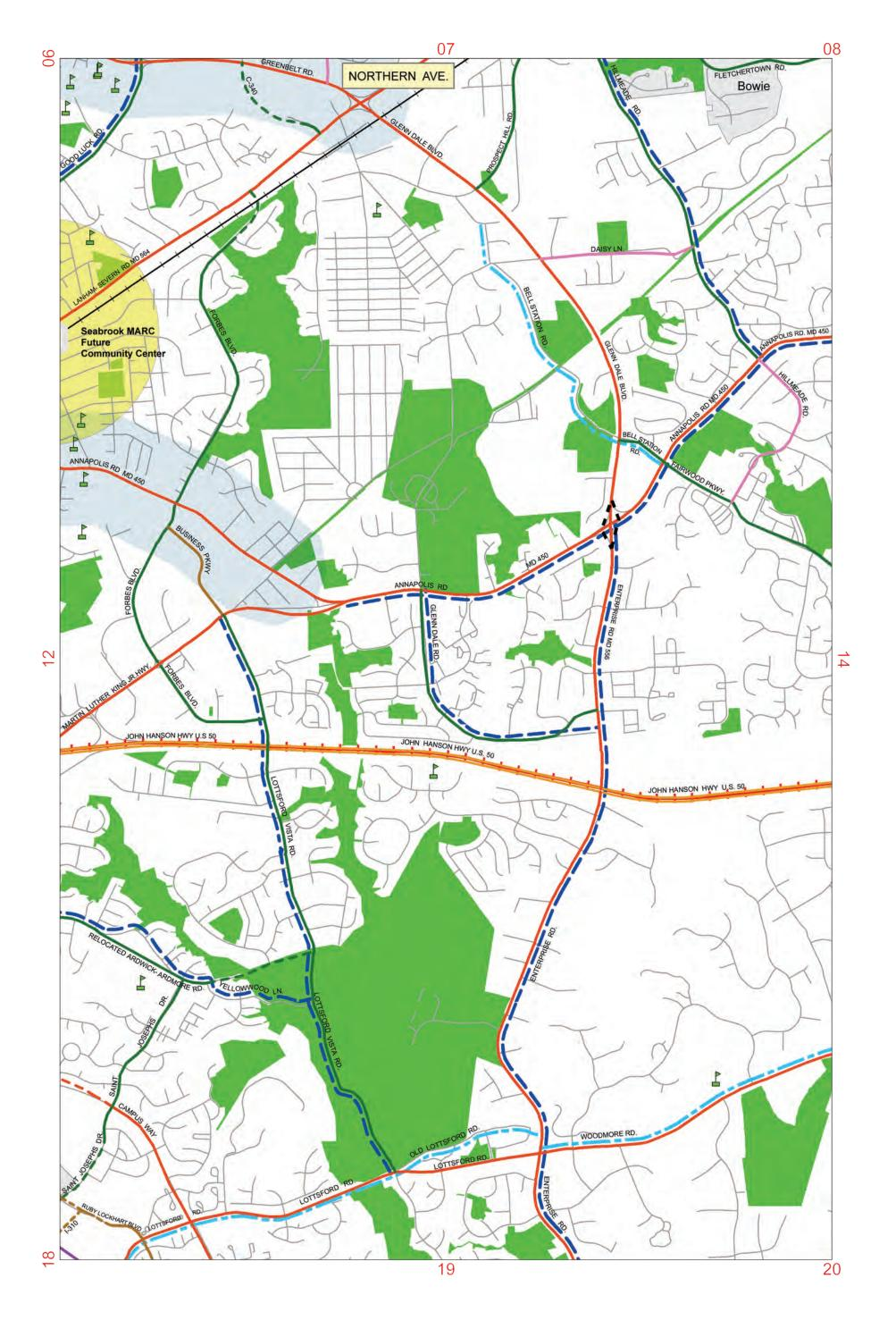
Map 10



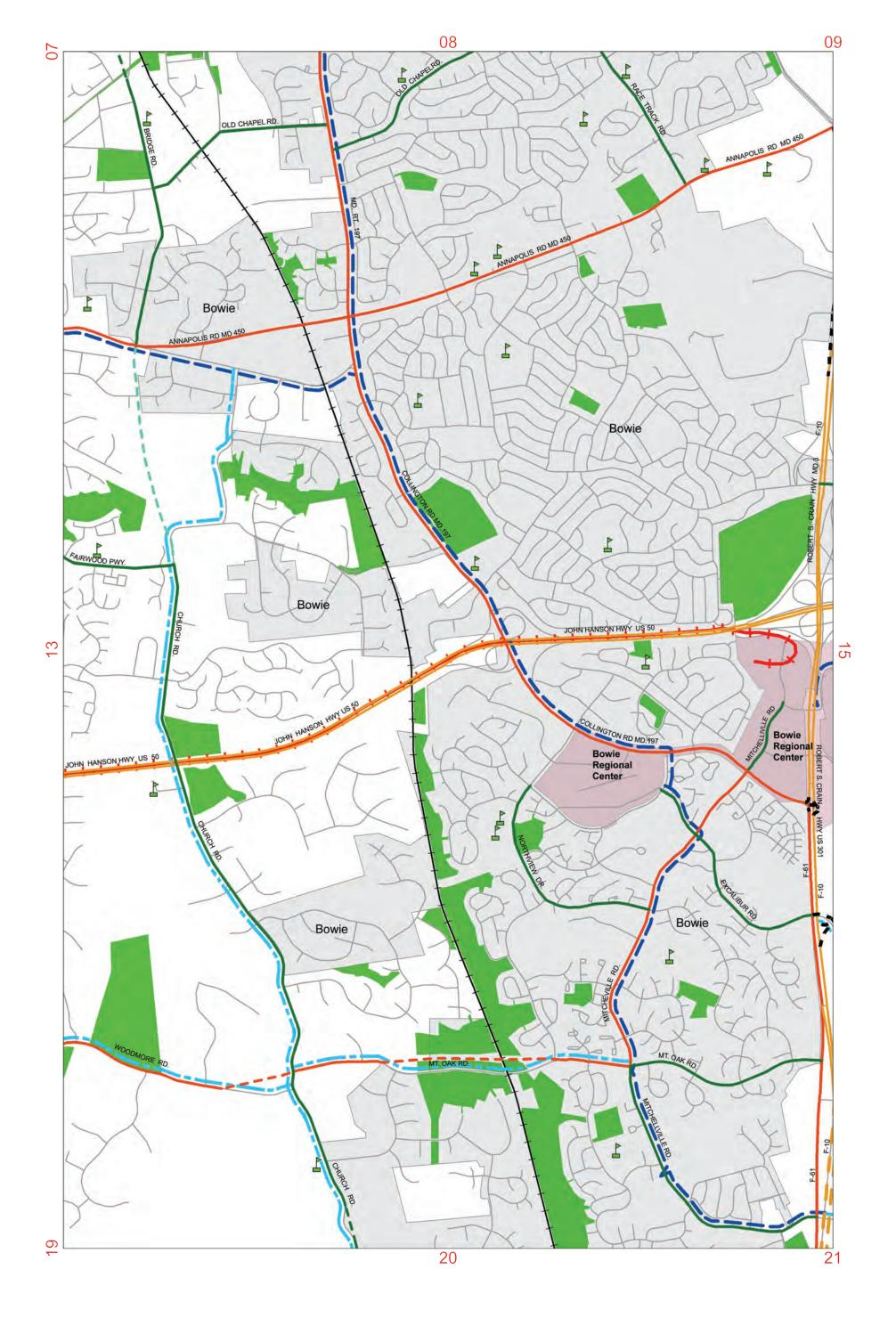
Map 11



Map 12

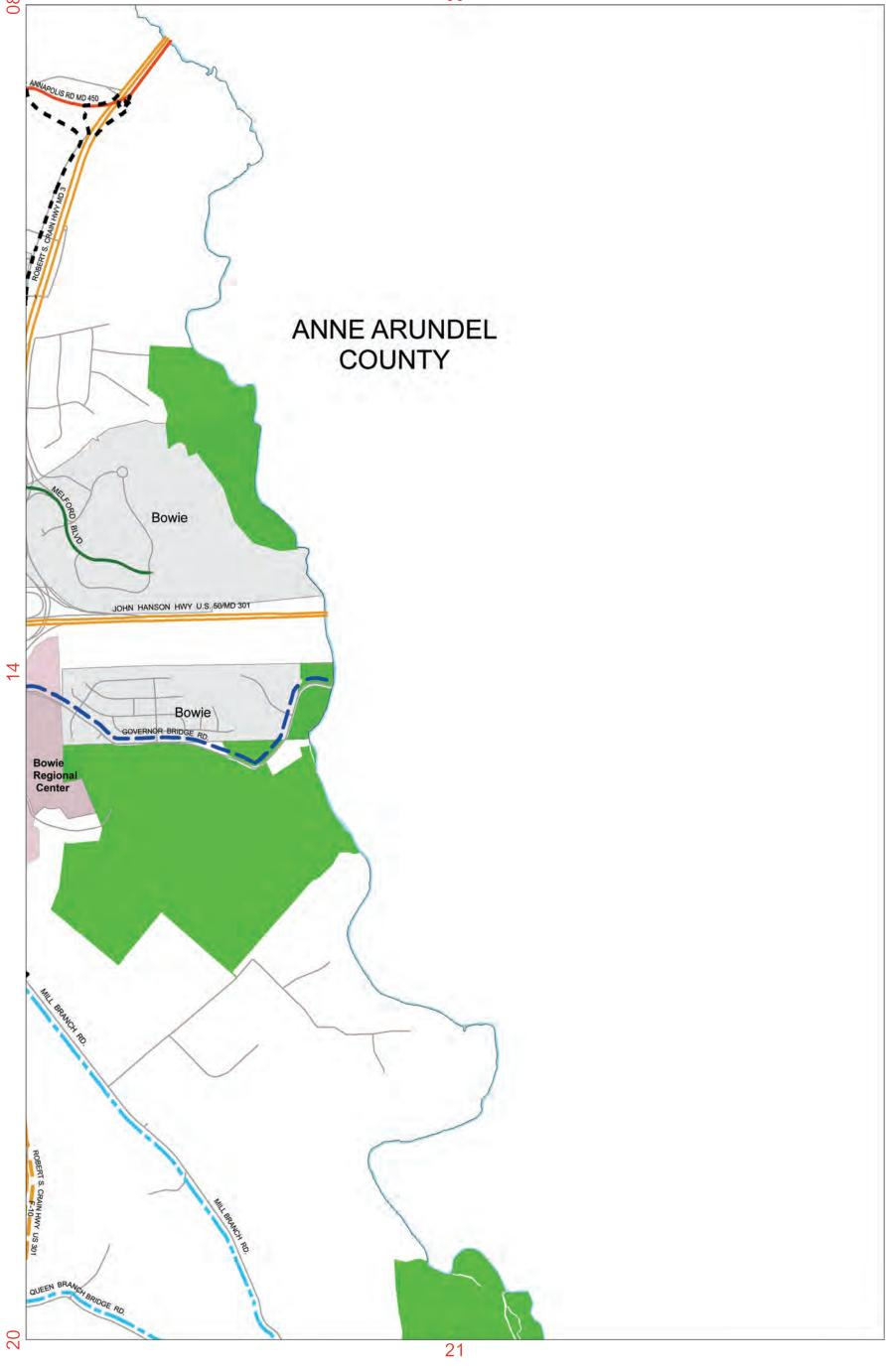


Map 13




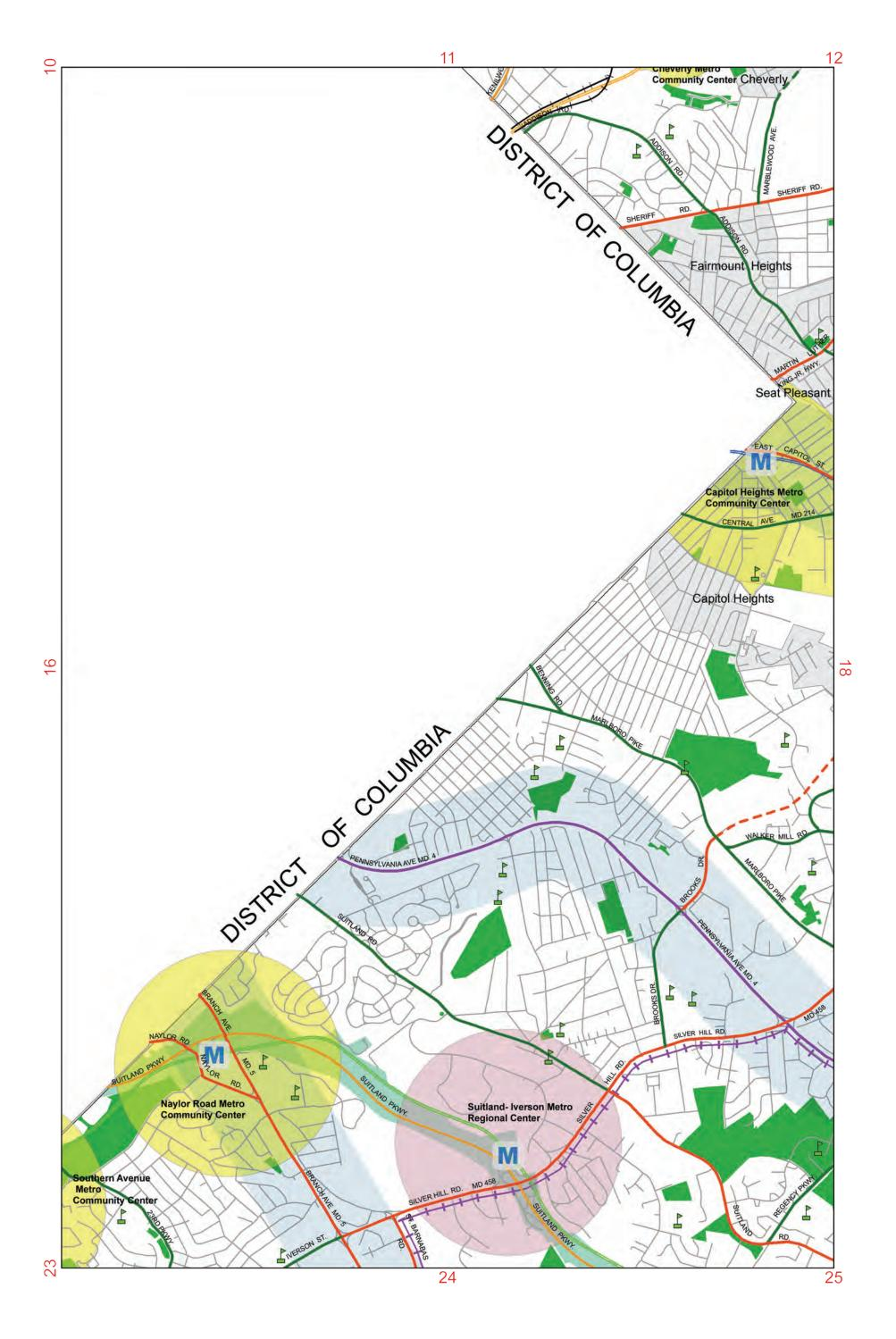
Map 14



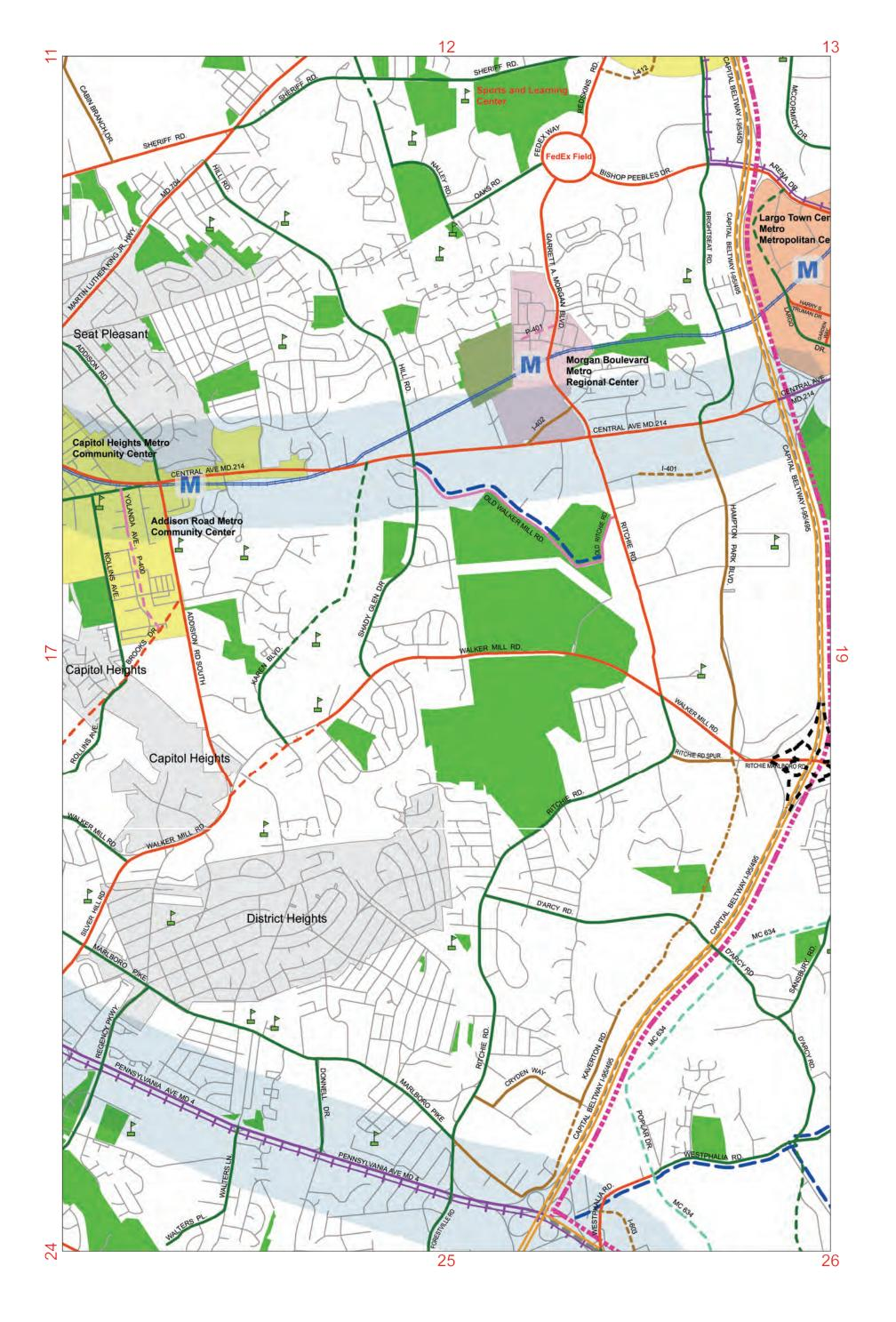


Map 15

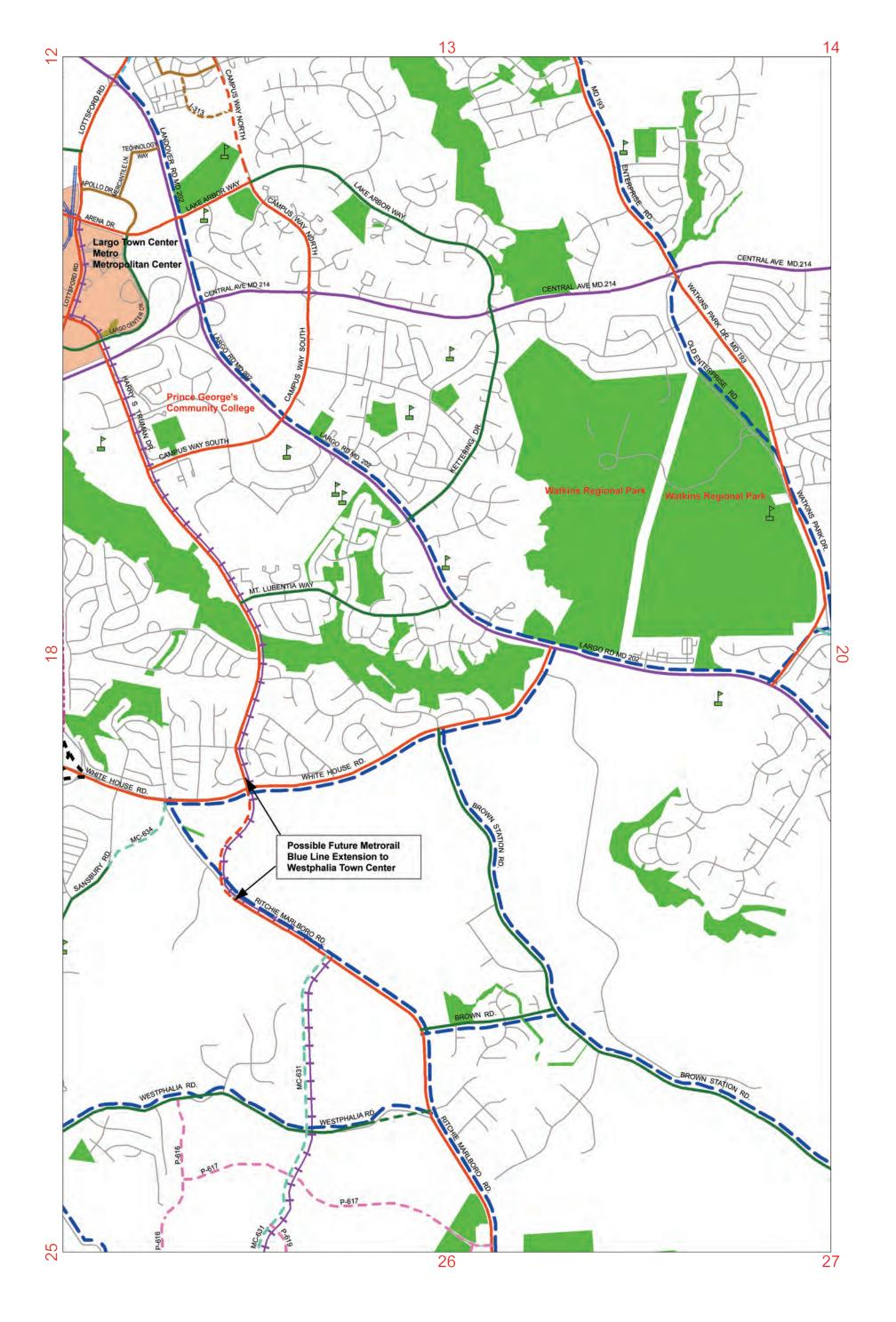




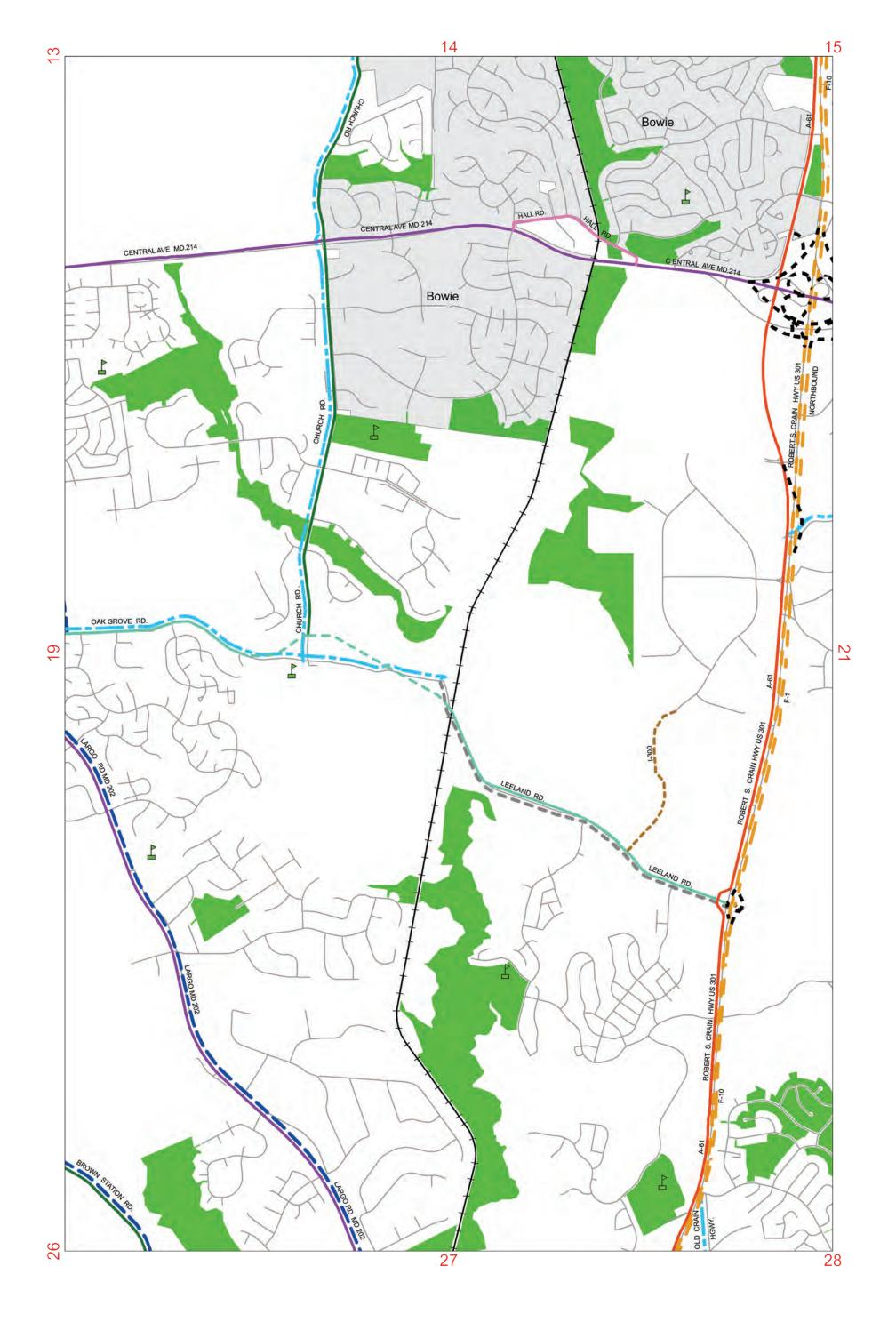
Map 17

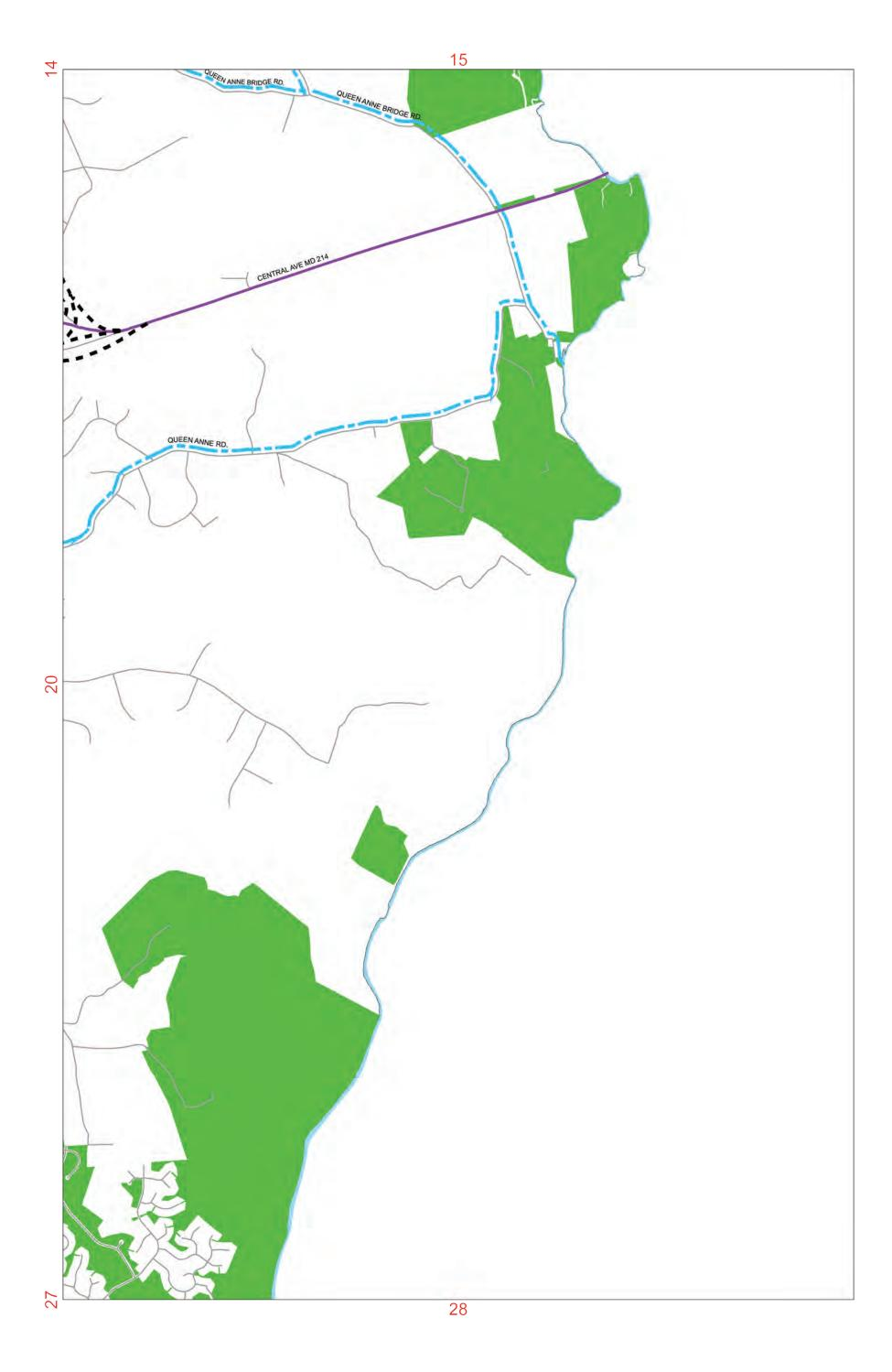


Map 18

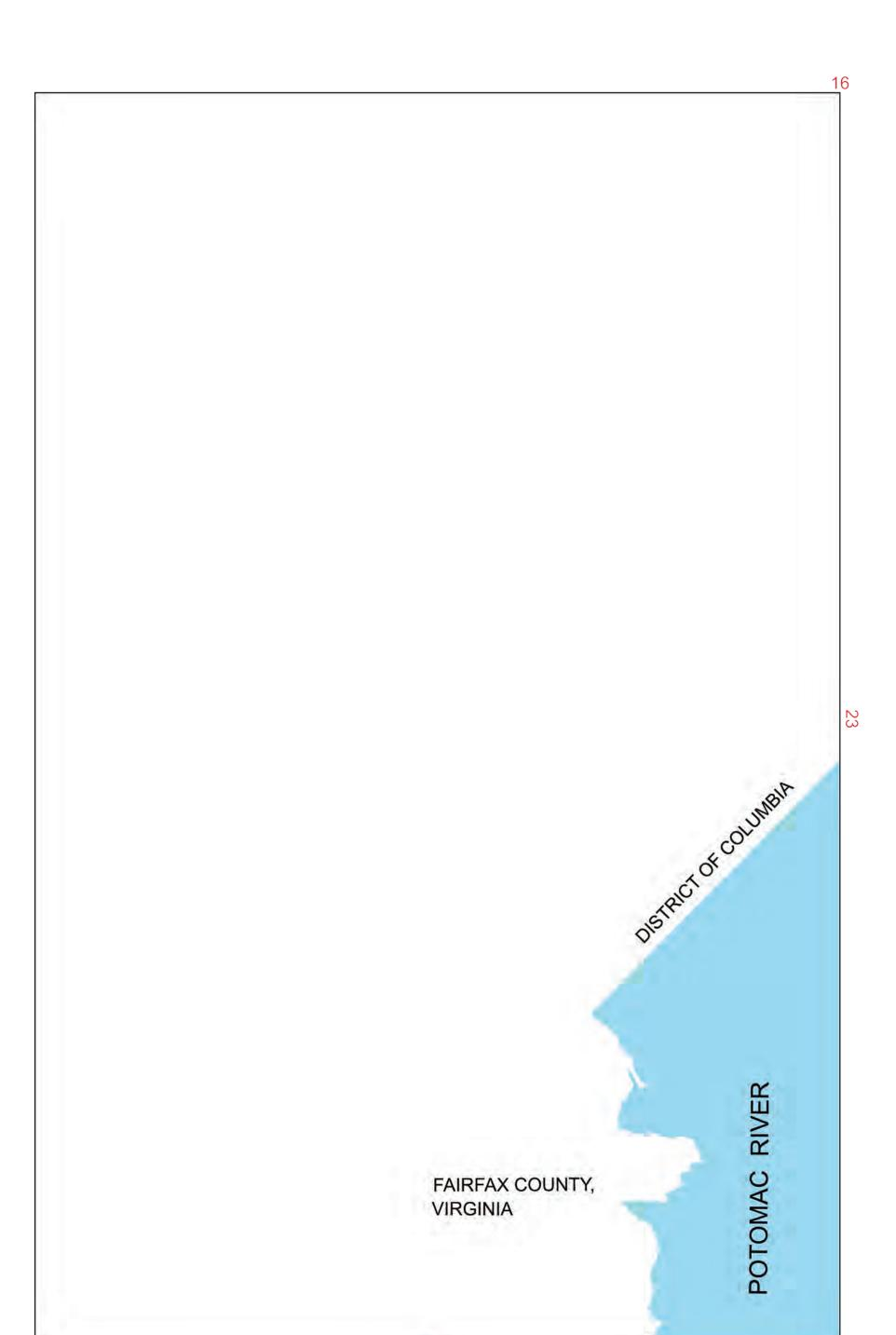


Map 19

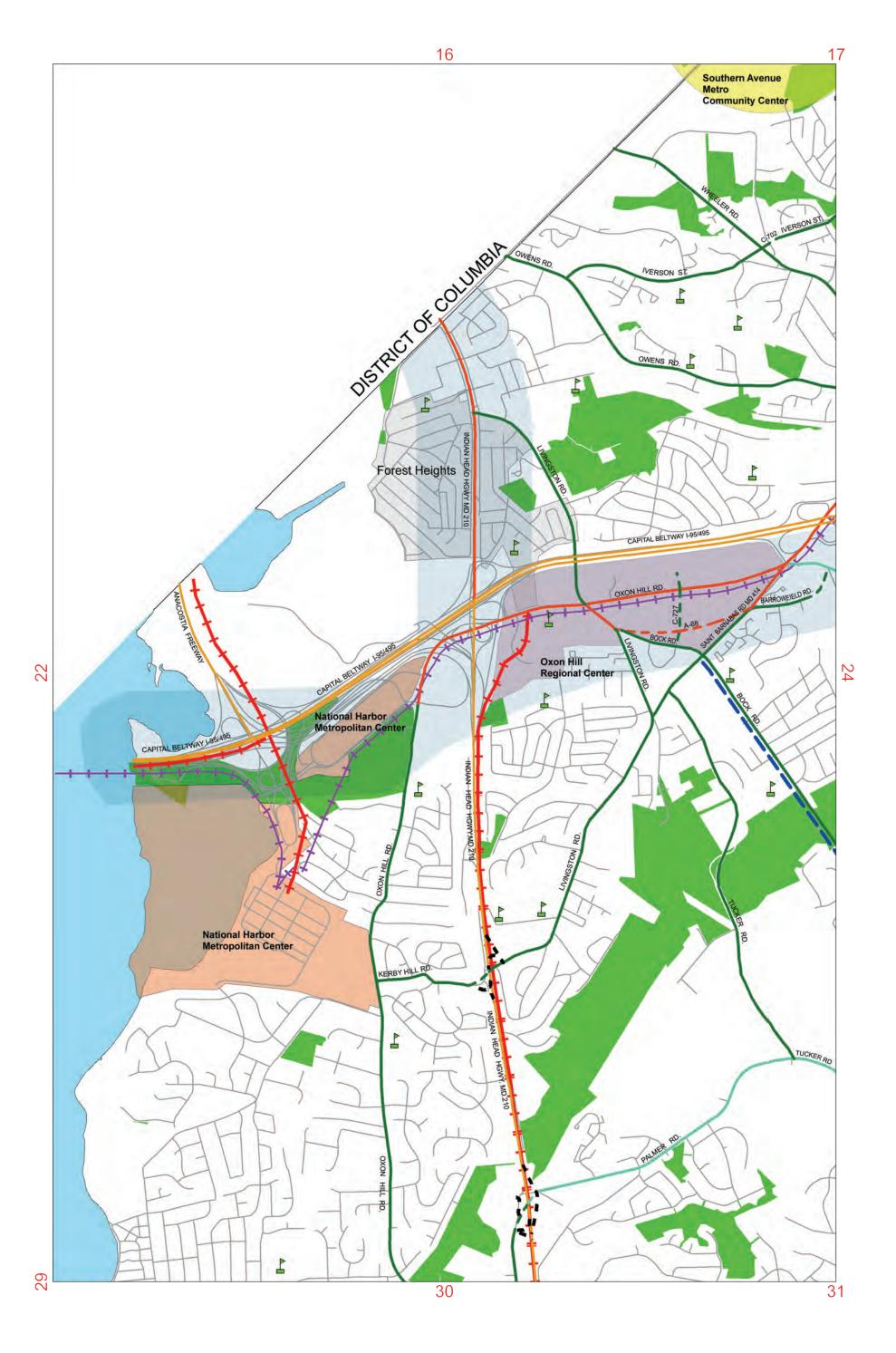


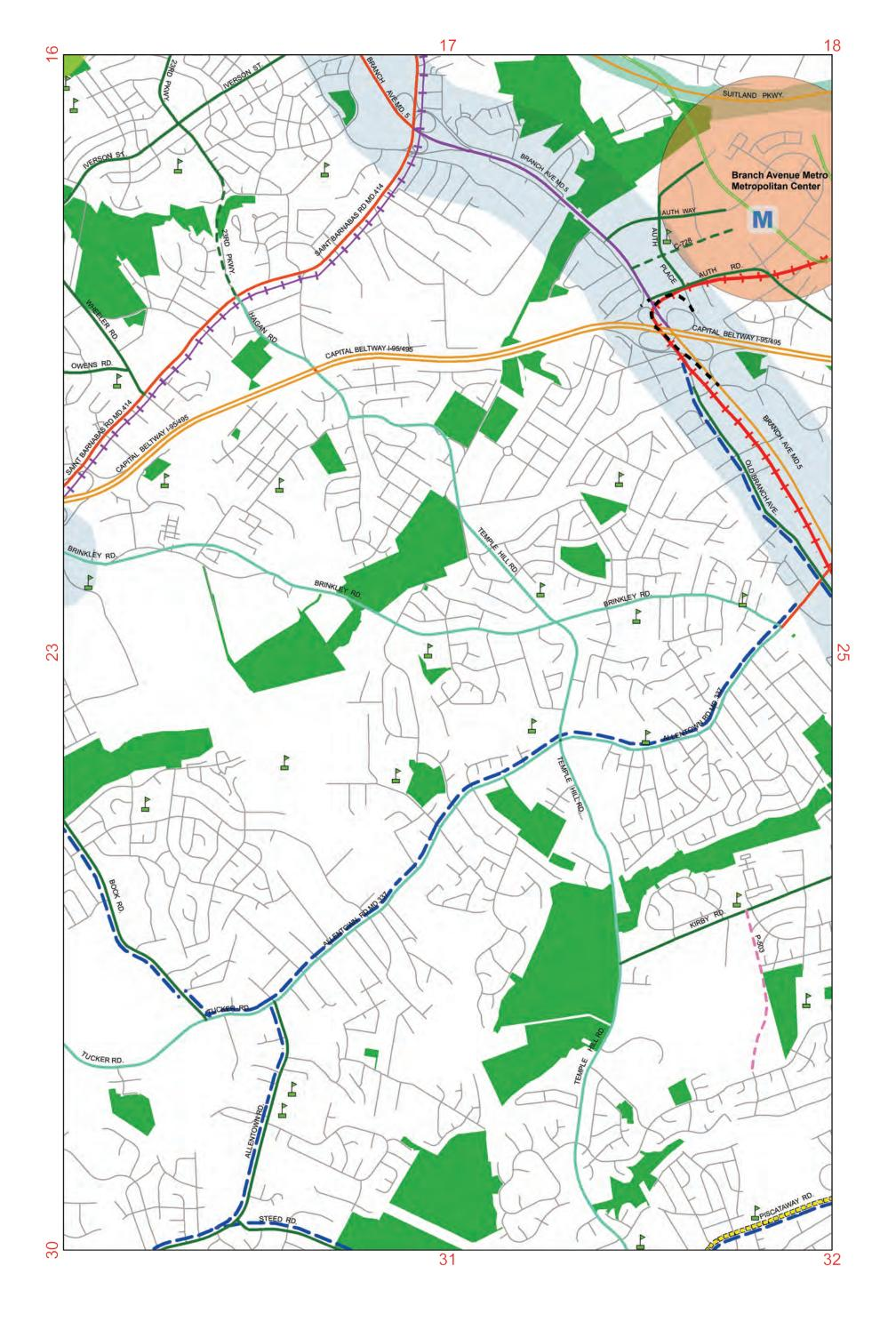


Map 21

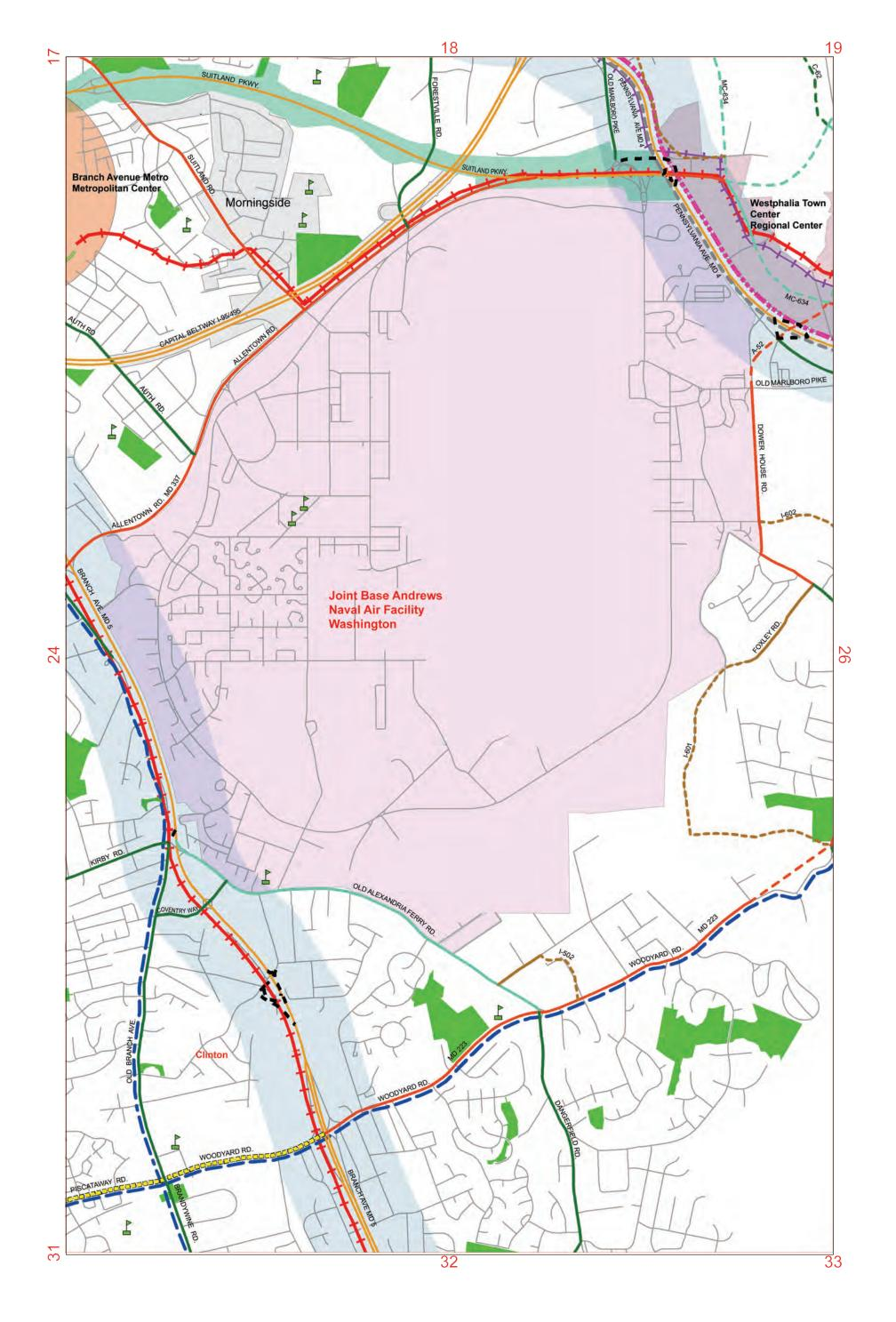


29 30

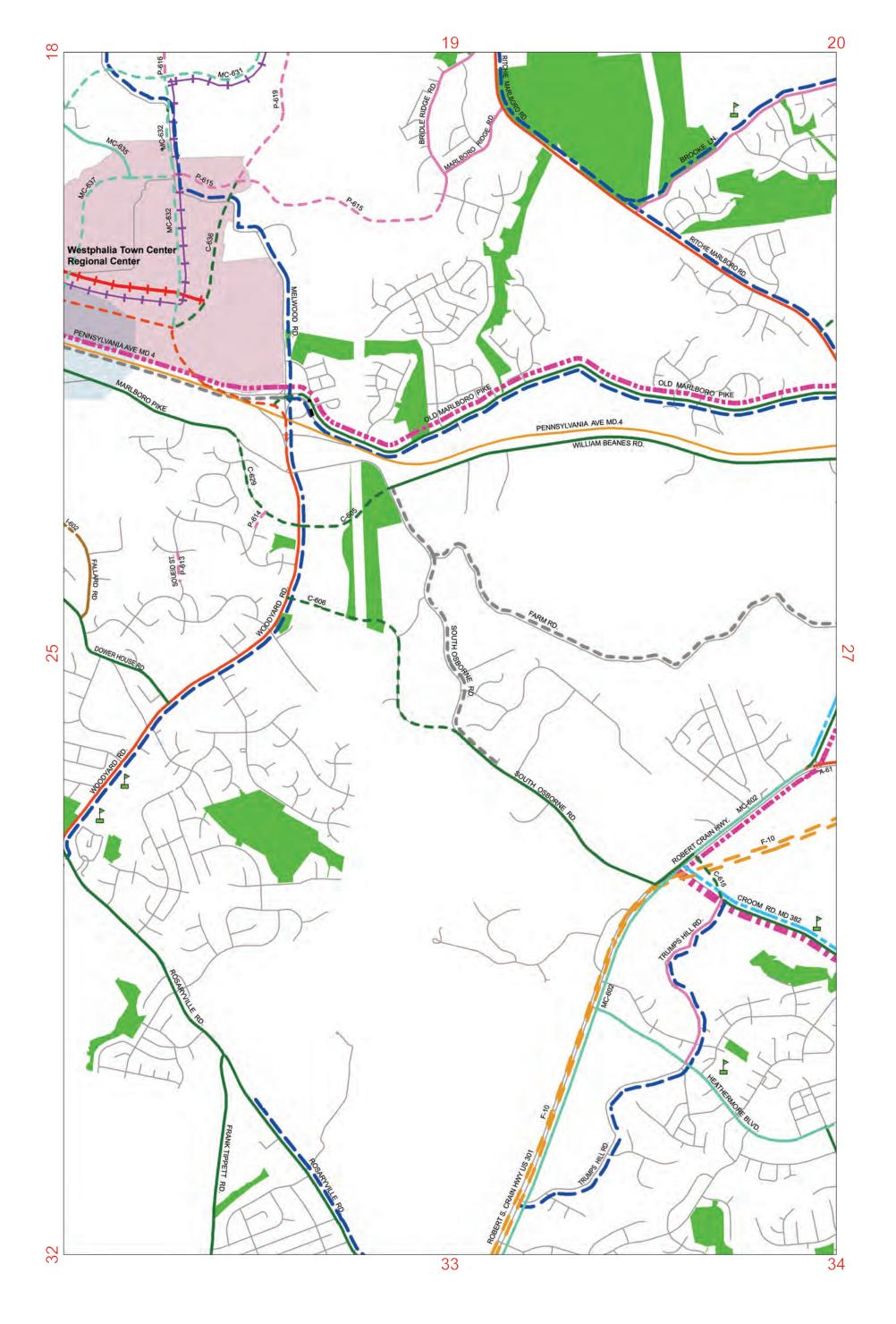


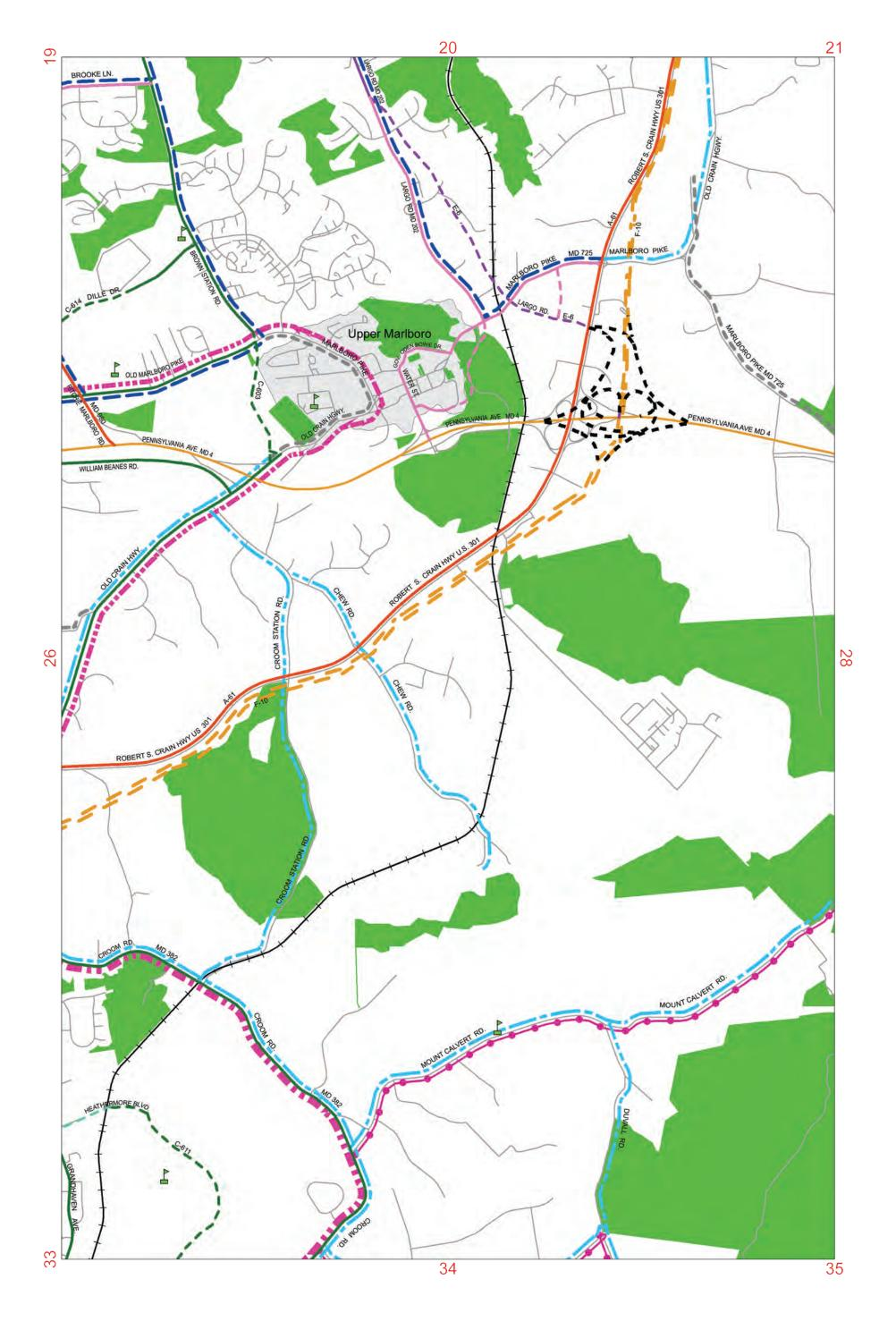


Map 24

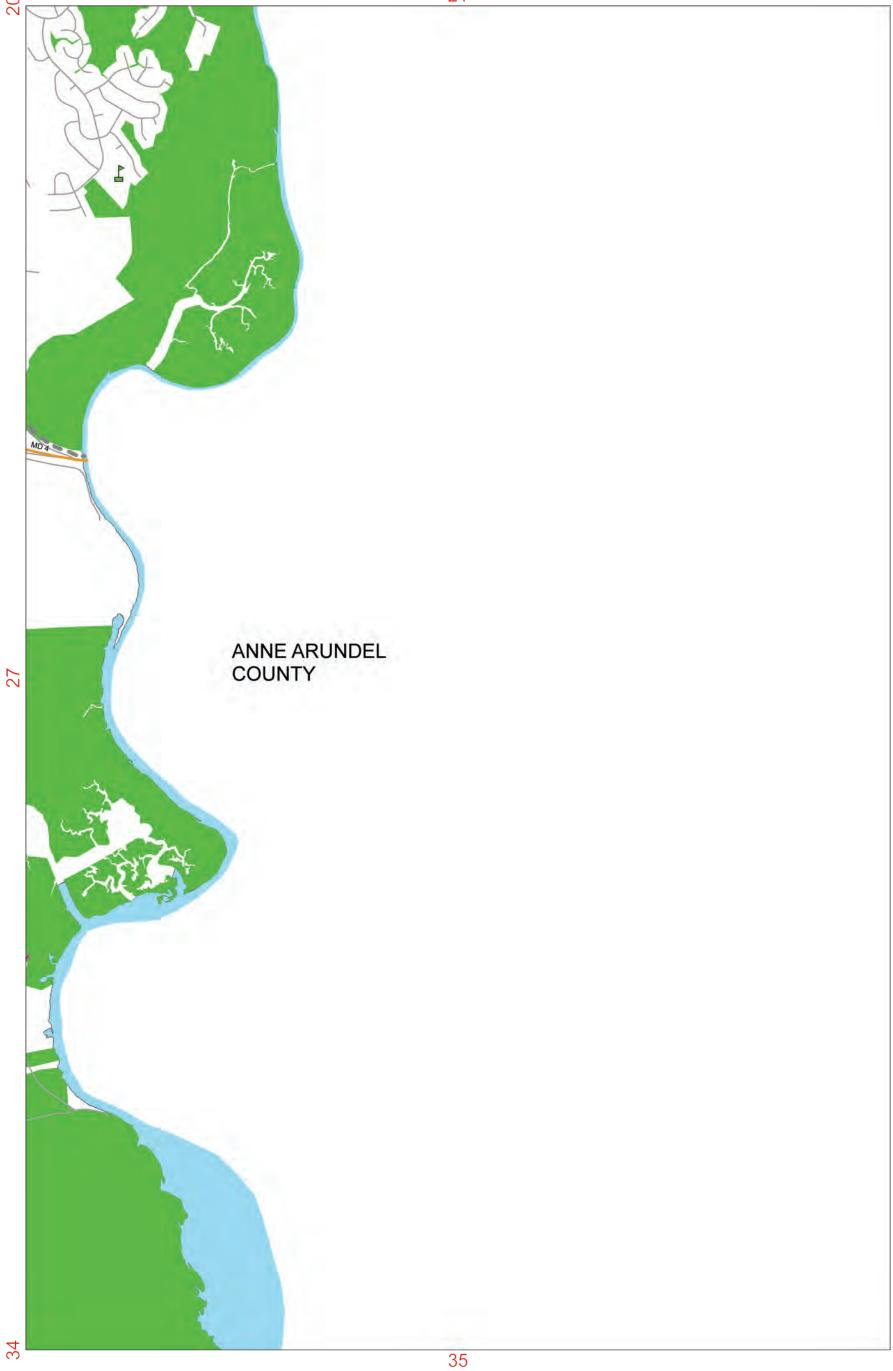


Map 25

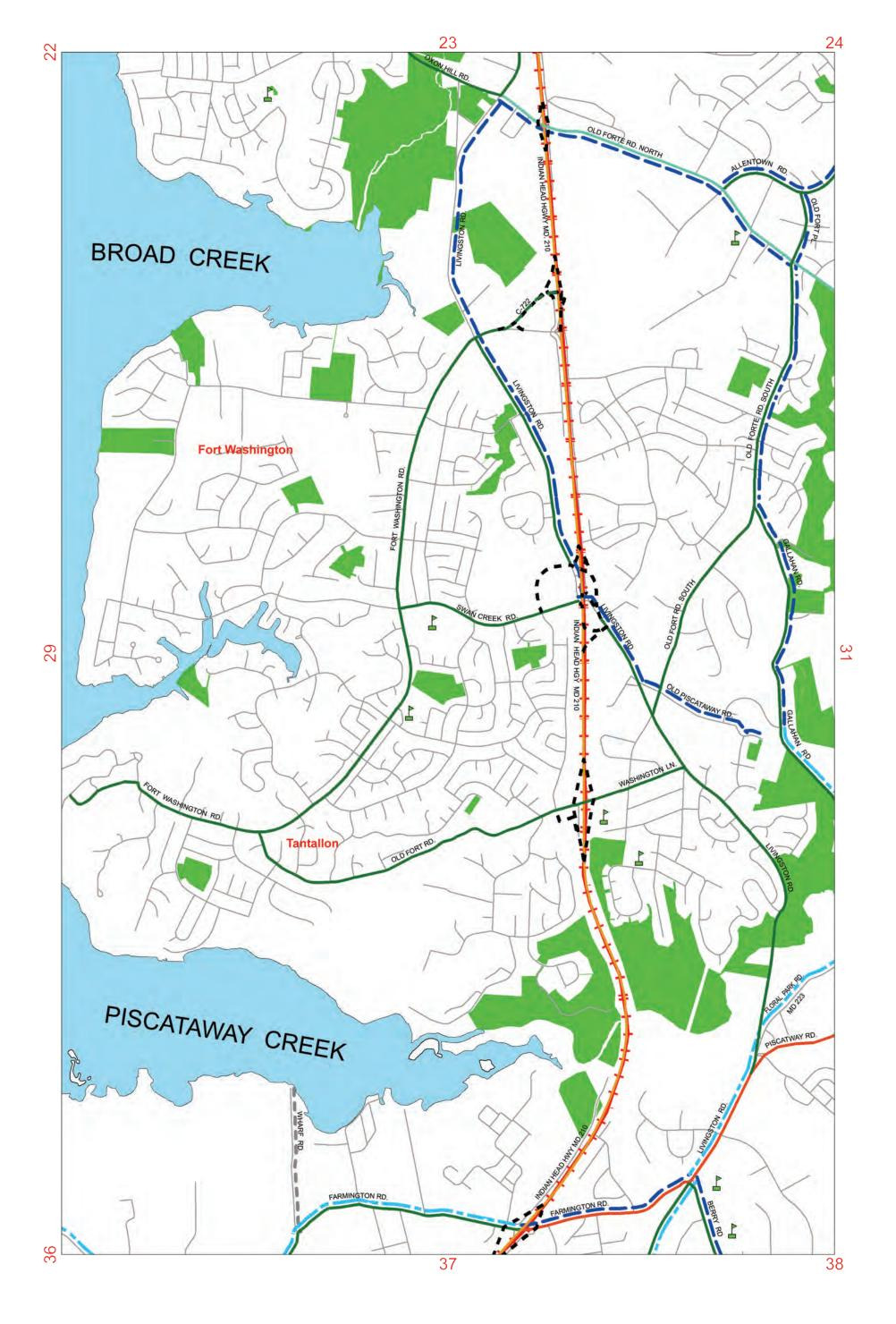


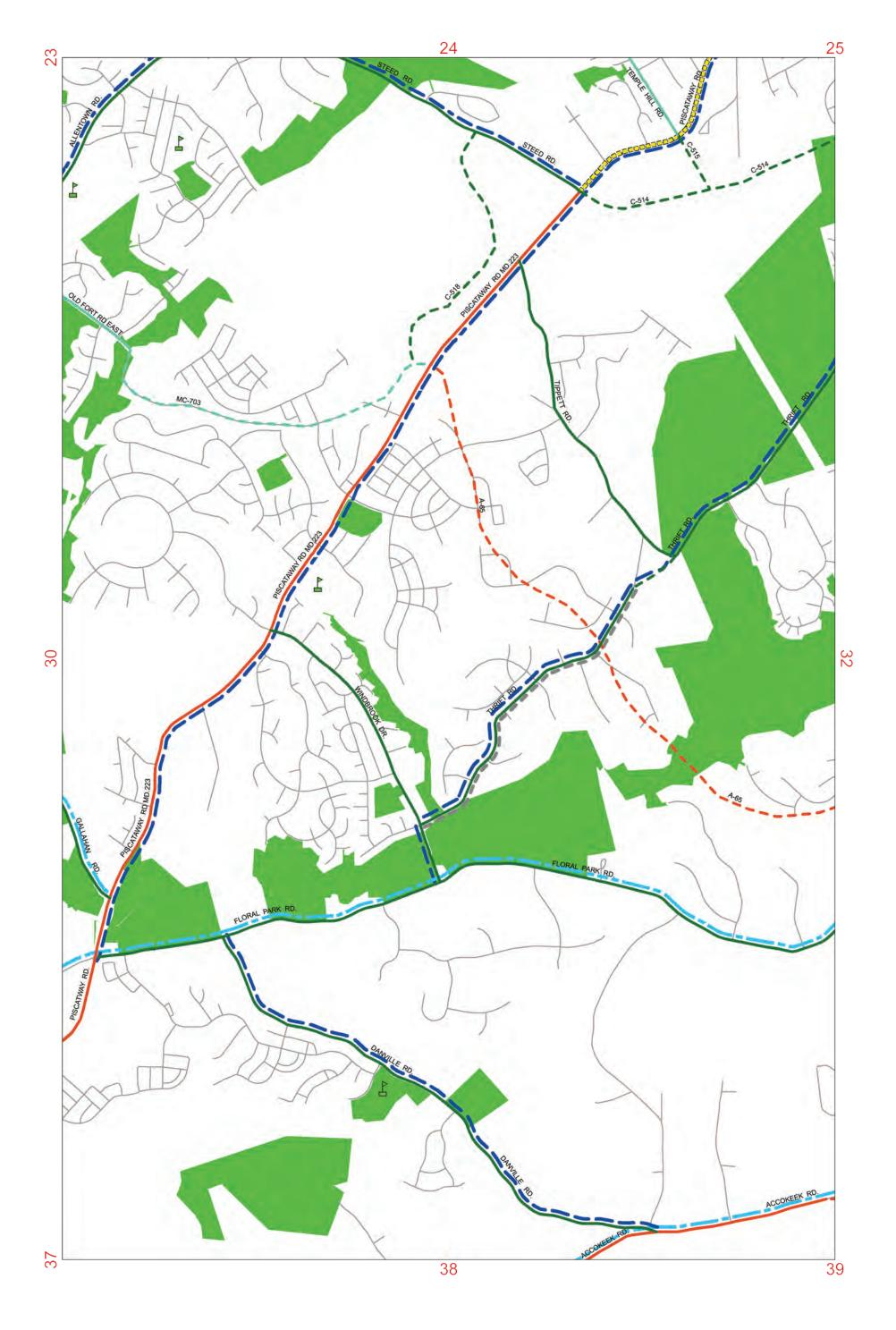


Map 27

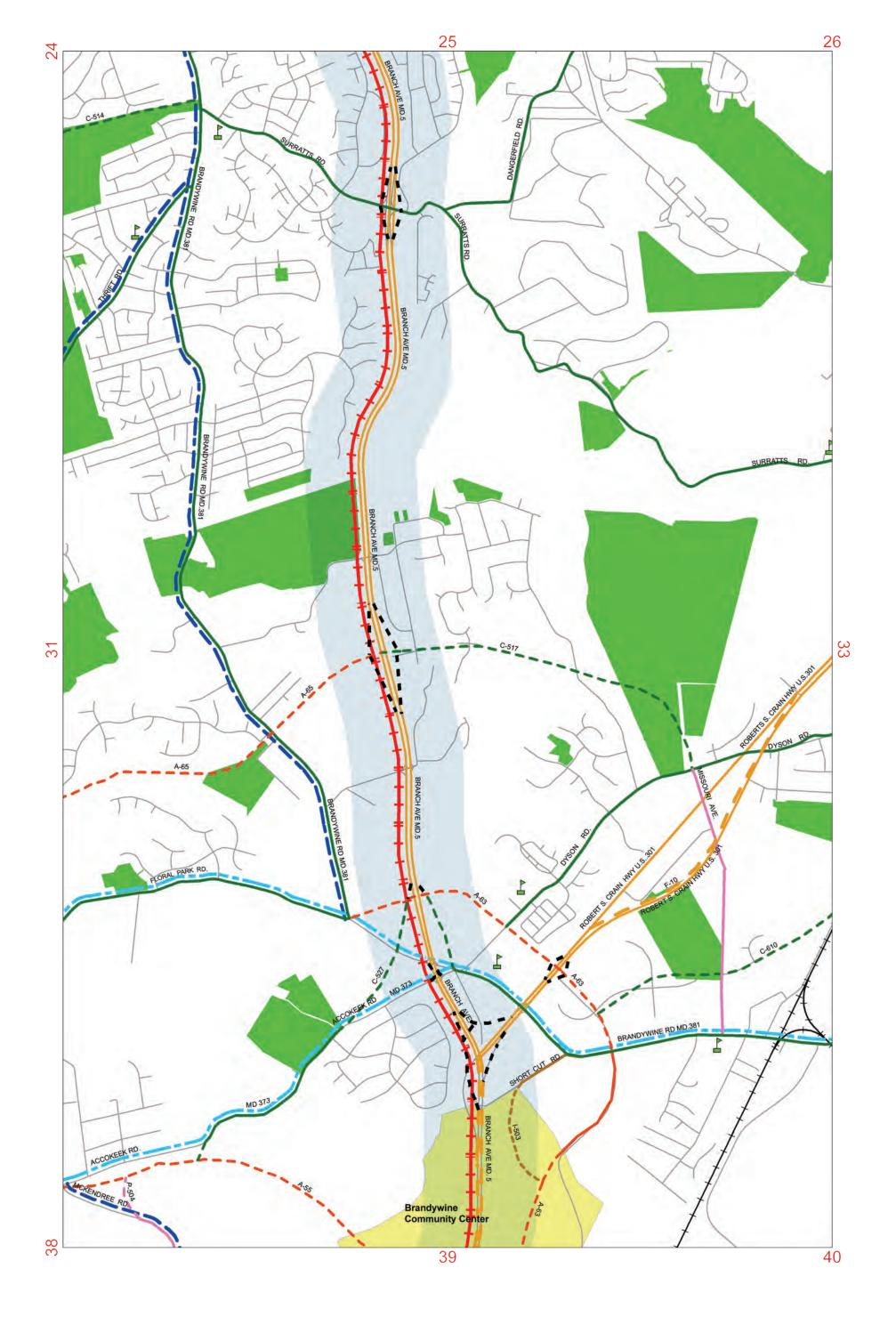




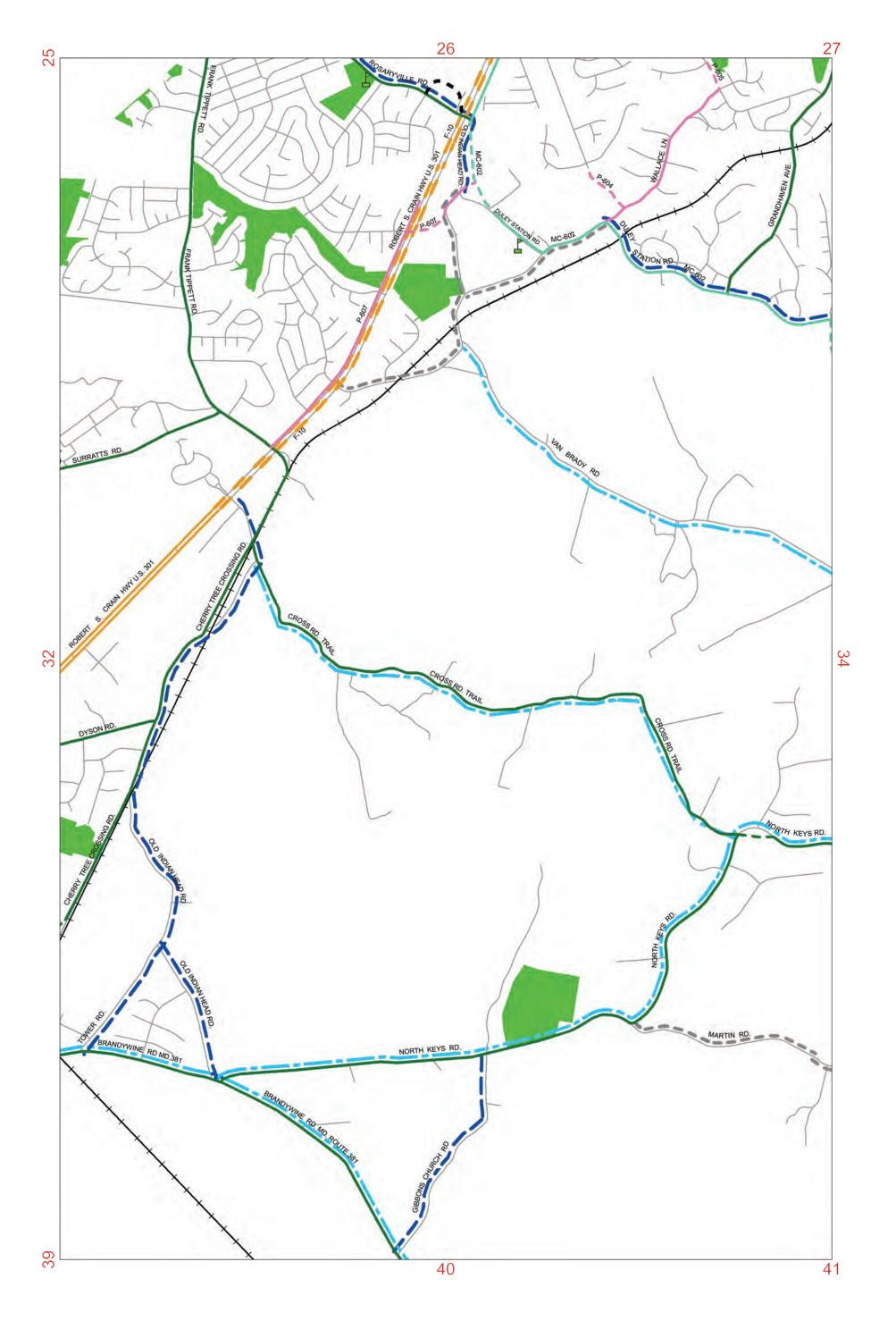




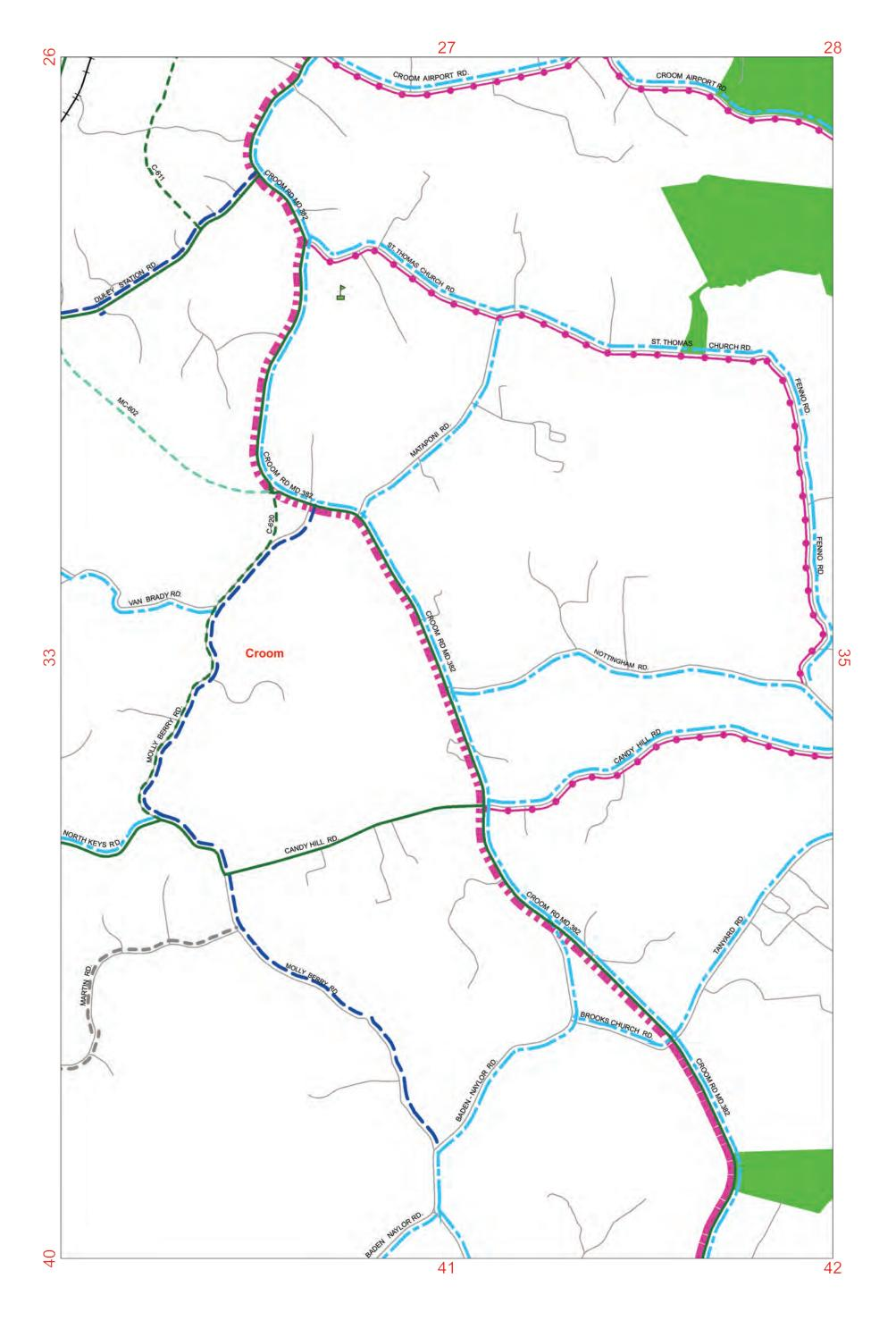
Map 31



Map 32

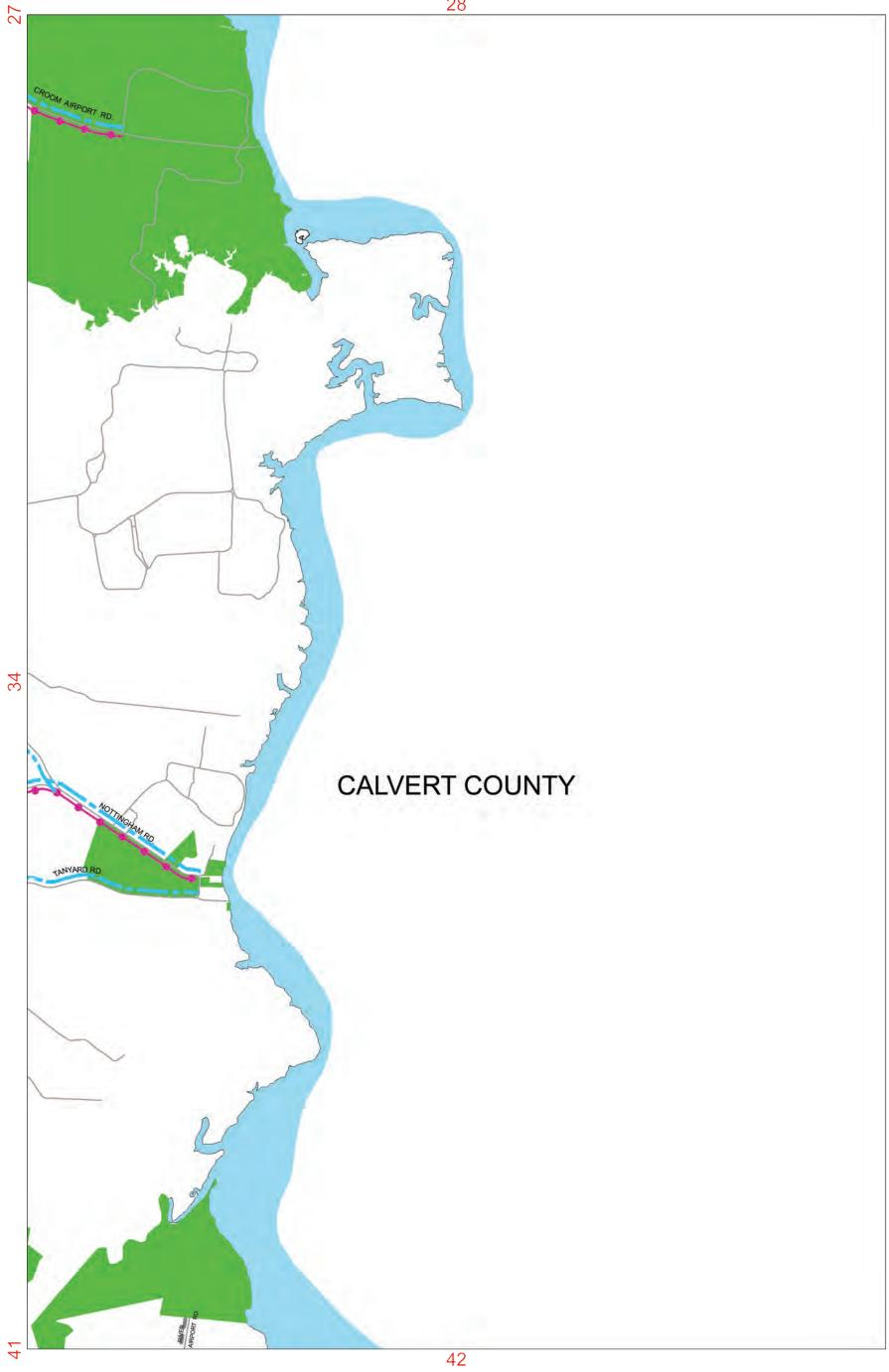


Map 33

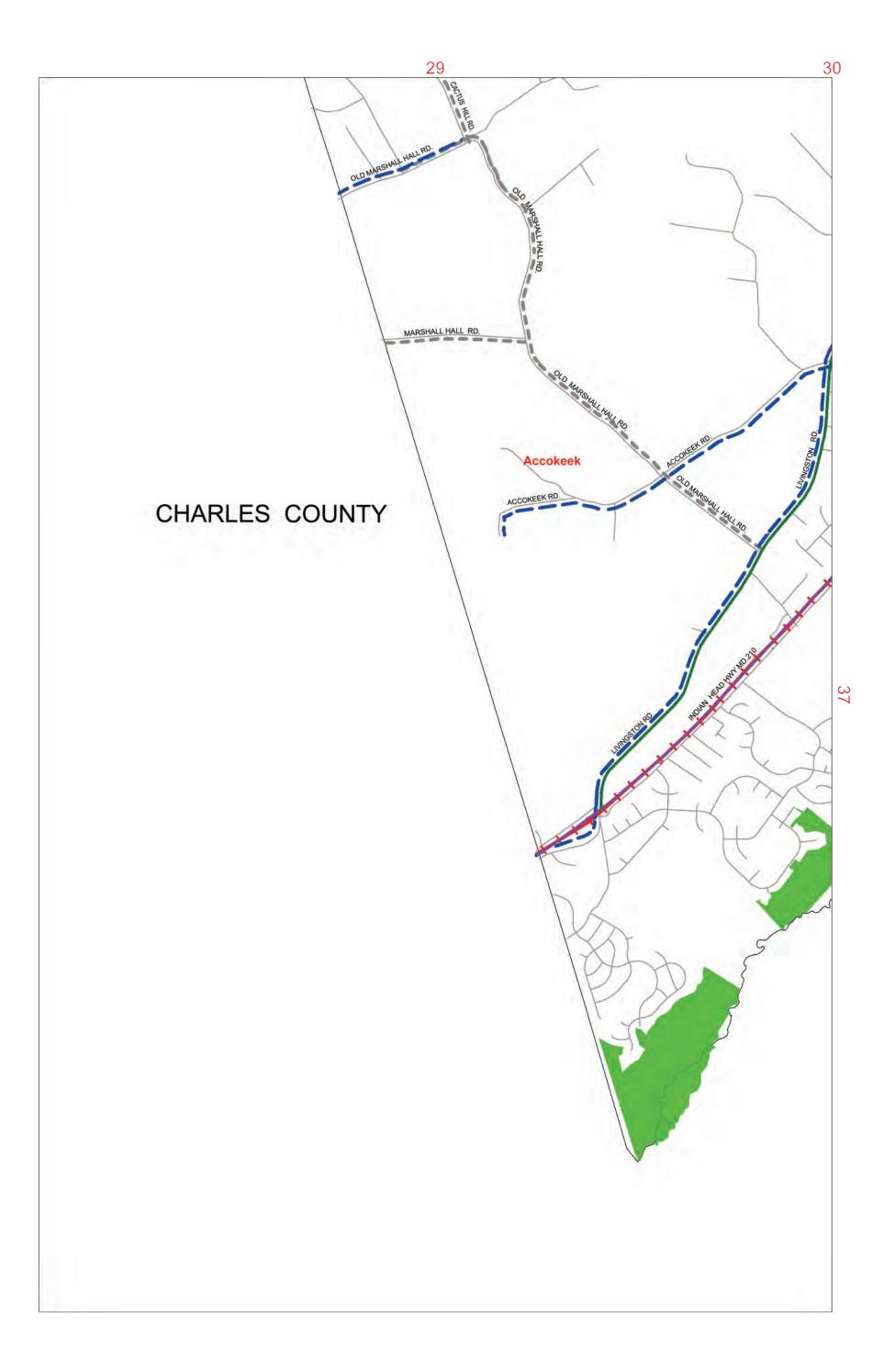


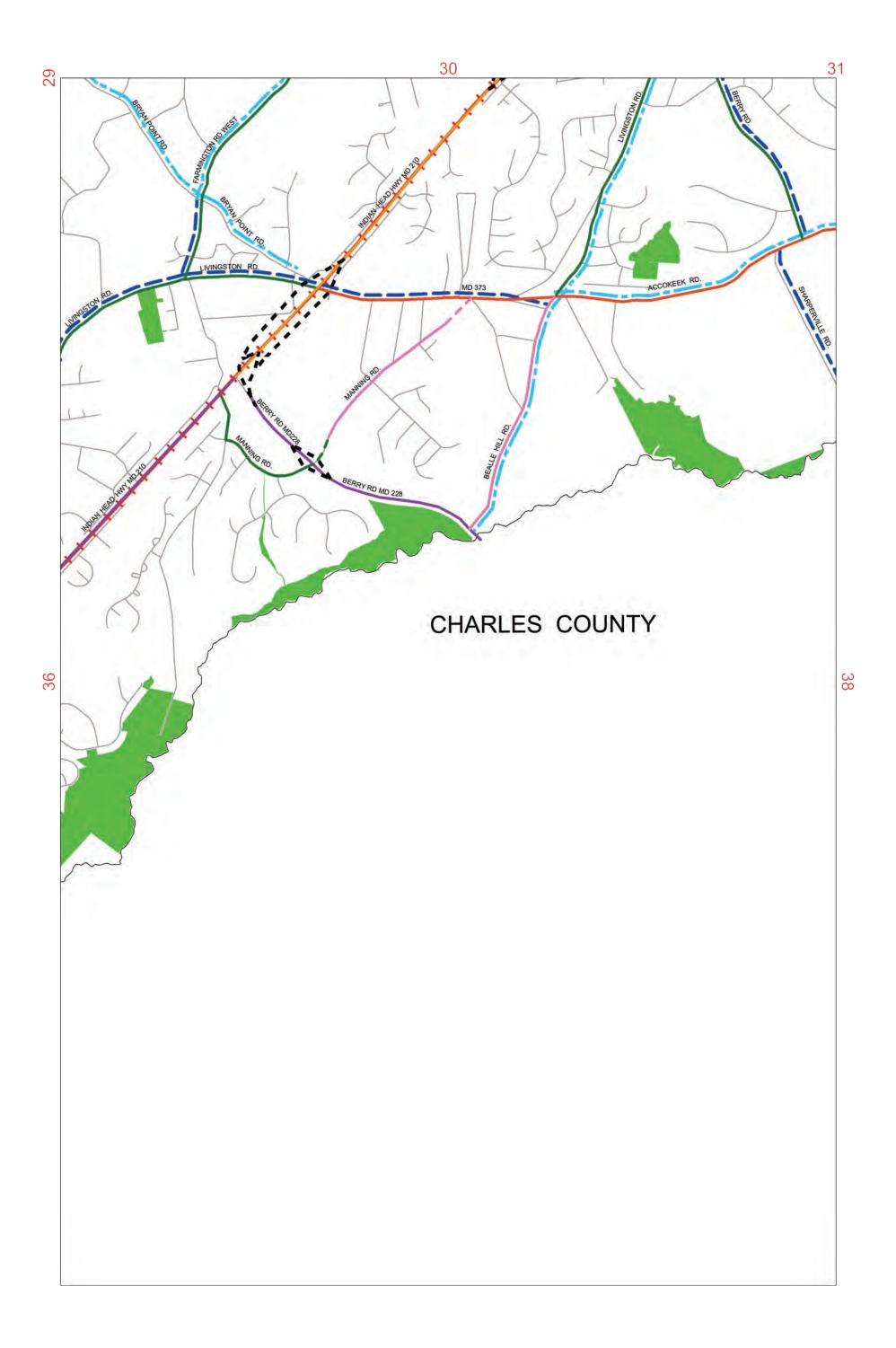
Map 34

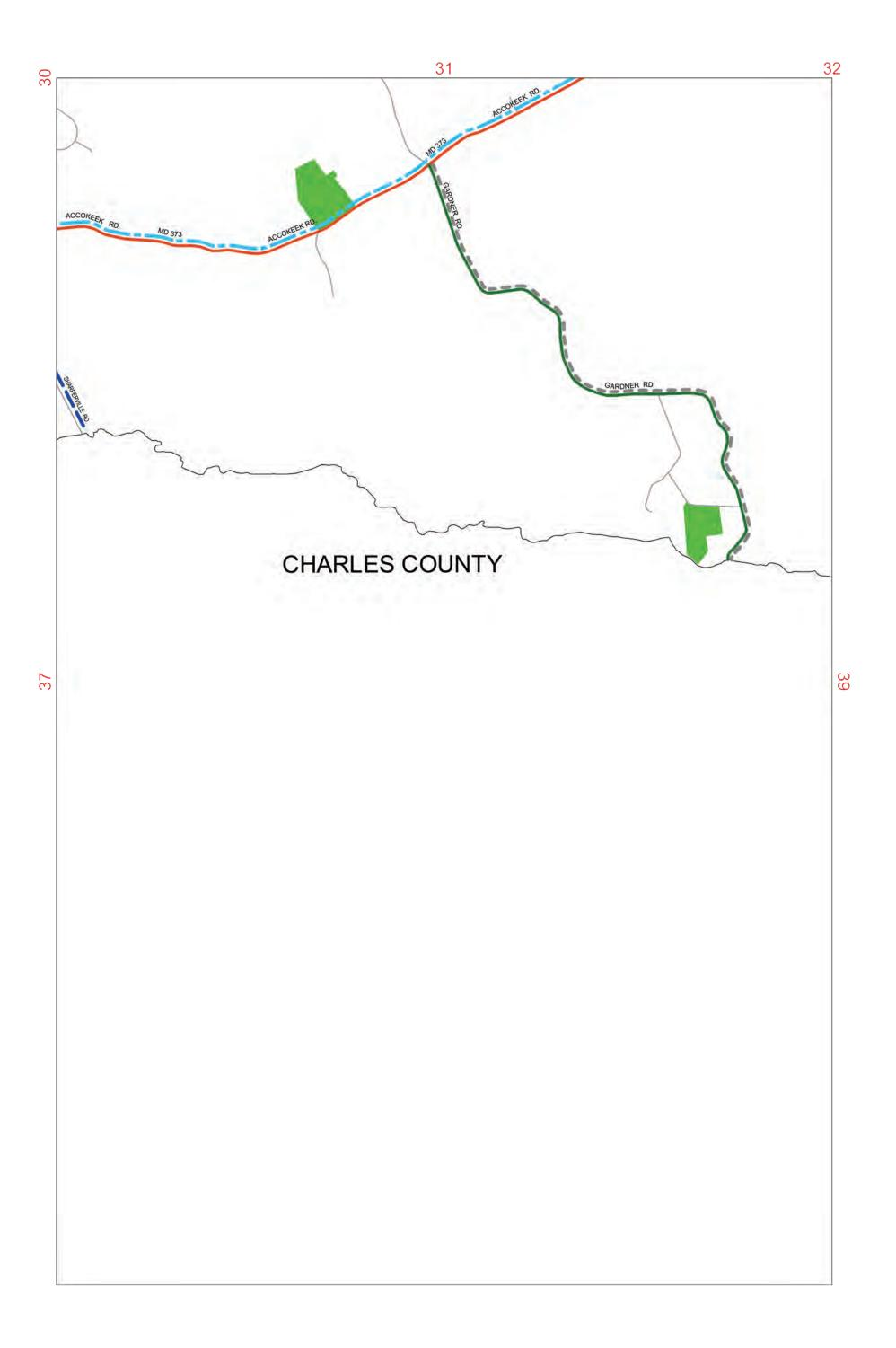


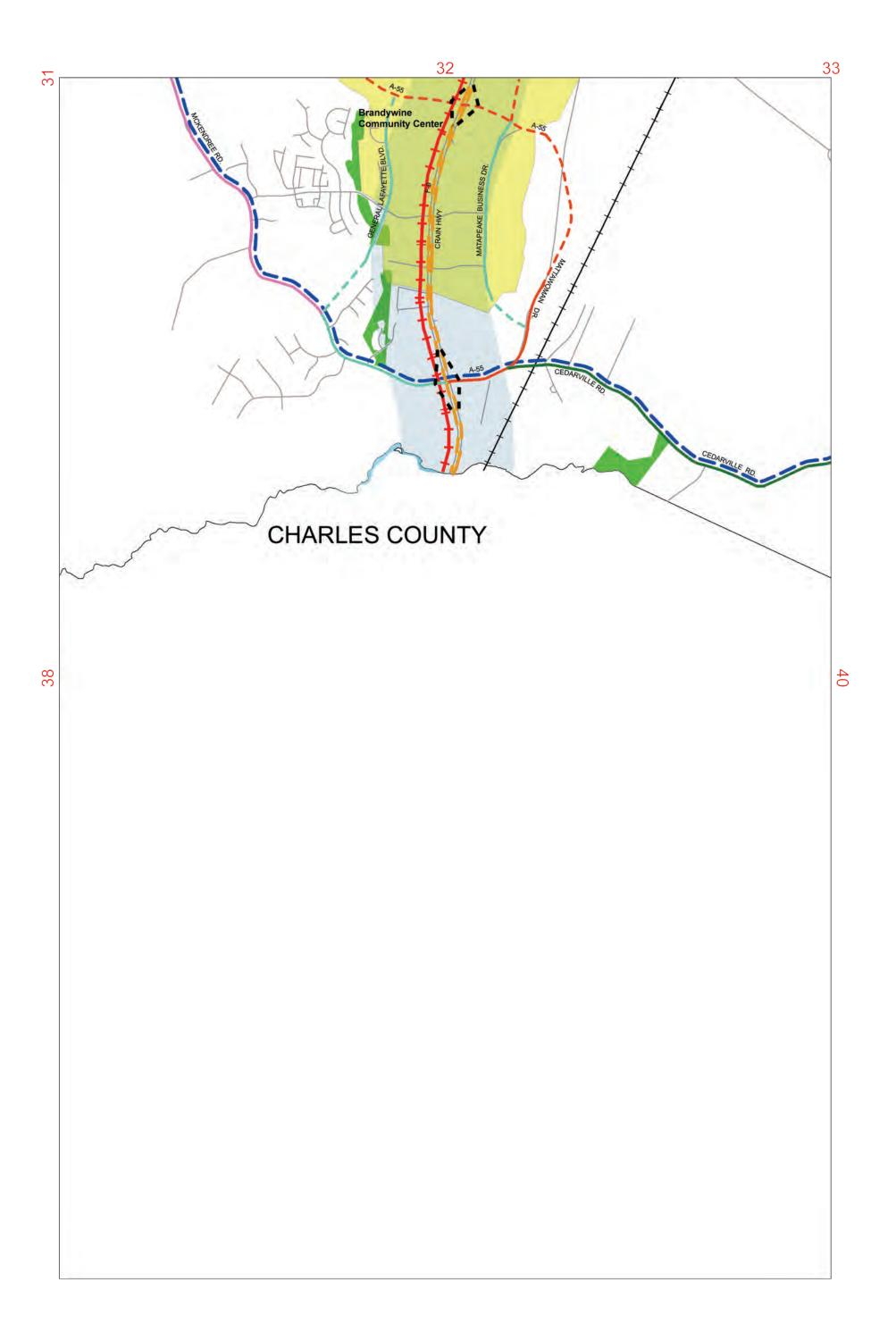


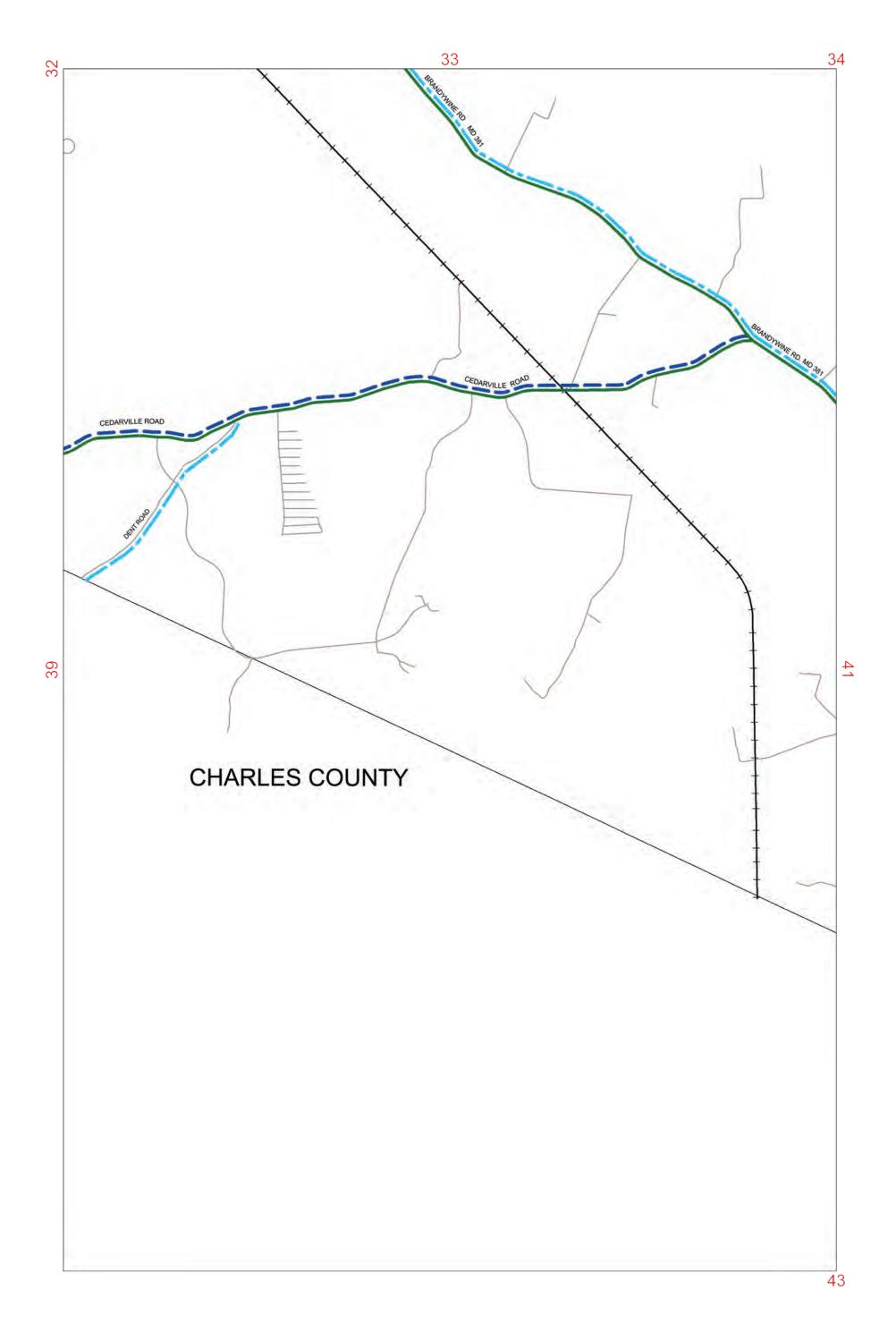
Map 35

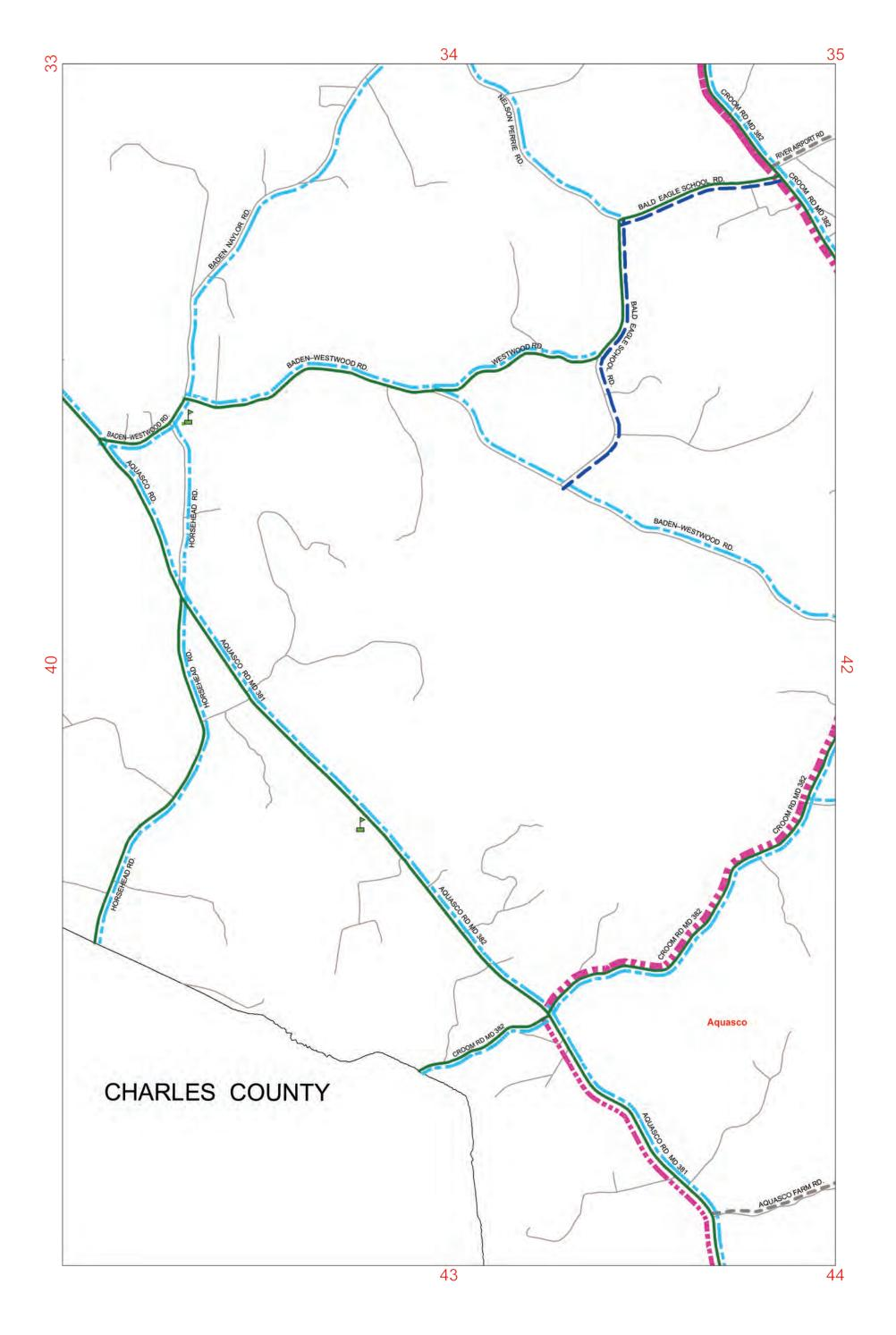




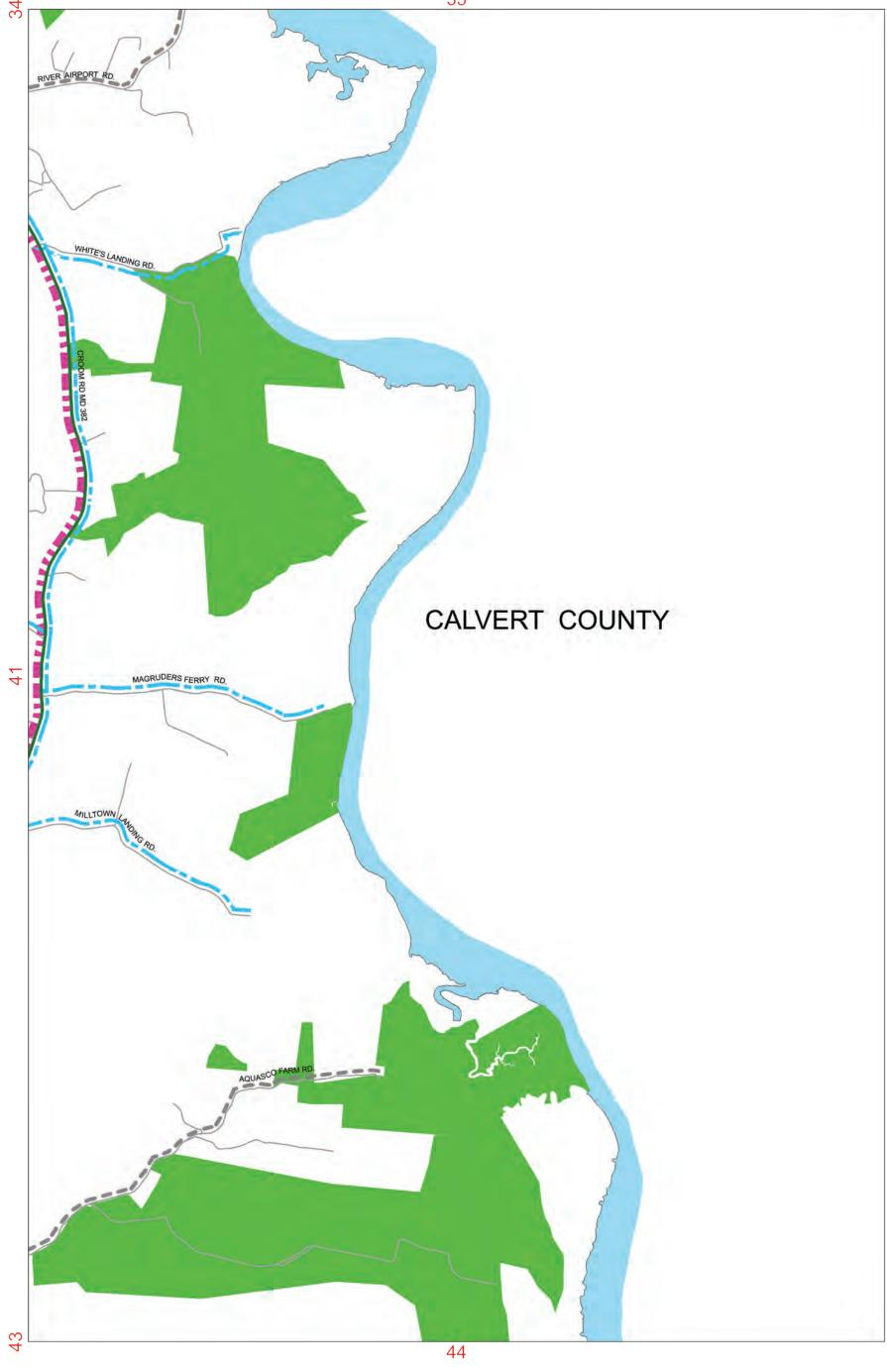








Map 41



Map 42

